

Kent Academic Repository

Correa, Diego F., Stevenson, Pablo R., Umaña, Maria Natalia, Coelho, Luiz de Souza, Lima Filho, Diógenes de Andrade, Salomão, Rafael P., Amaral, Iêda Leão do, Wittmann, Florian, Matos, Francisca Dionízia de Almeida, Castilho, Carolina V. and others (2023) *Geographic patterns of tree dispersal modes in Amazonia and their ecological correlates*. Global Ecology and Biogeography, 32 (1). pp. 49-69. ISSN 1466-822X.

Downloaded from

https://kar.kent.ac.uk/99321/ The University of Kent's Academic Repository KAR

The version of record is available from

https://doi.org/10.1111/geb.13596

This document version

Publisher pdf

DOI for this version

Licence for this version

CC BY-NC-ND (Attribution-NonCommercial-NoDerivatives)

Additional information

Versions of research works

Versions of Record

If this version is the version of record, it is the same as the published version available on the publisher's web site. Cite as the published version.

Author Accepted Manuscripts

If this document is identified as the Author Accepted Manuscript it is the version after peer review but before type setting, copy editing or publisher branding. Cite as Surname, Initial. (Year) 'Title of article'. To be published in *Title* of *Journal*, Volume and issue numbers [peer-reviewed accepted version]. Available at: DOI or URL (Accessed: date).

Enquiries

If you have questions about this document contact ResearchSupport@kent.ac.uk. Please include the URL of the record in KAR. If you believe that your, or a third party's rights have been compromised through this document please see our Take Down policy (available from https://www.kent.ac.uk/guides/kar-the-kent-academic-repository#policies).

4668238, 2023, 1, Downloaded from https://onlinelibrary.wiley.com/doi/10.1111/geb.13596 by Test, Wiley Online Library on [13/01/2023]. See the Terms and Conditions (https://onlinelibrary.wiley.com/erms

RESEARCH ARTICLE



Geographic patterns of tree dispersal modes in Amazonia and their ecological correlates

```
Diego F. Correa<sup>1,2</sup> Pablo R. Stevenson<sup>1</sup> Maria Natalia Umaña<sup>3</sup>
Luiz de Souza Coelho<sup>4</sup> | Diógenes de Andrade Lima Filho<sup>4</sup> | Rafael P. Salomão<sup>5,6</sup> |
Iêda Leão do Amaral<sup>4</sup> | Florian Wittmann<sup>7,8</sup> | Francisca Dionízia de Almeida Matos<sup>4</sup> |
Carolina V. Castilho<sup>9</sup> | Oliver L. Phillips<sup>10</sup> | Juan Ernesto Guevara<sup>11,12</sup> |
Marcelo de Jesus Veiga Carim<sup>13</sup> | William E. Magnusson<sup>14</sup> | Daniel Sabatier<sup>15</sup> |
Jean-François Molino<sup>15</sup> | Mariana Victória Irume<sup>4</sup> | Maria Pires Martins<sup>4</sup> |
José Renan da Silva Guimarães<sup>16</sup> | Olaf S. Bánki<sup>17</sup> | Maria Teresa Fernandez Piedade<sup>8</sup> |
Nigel C. A. Pitman<sup>18</sup> | Abel Monteagudo Mendoza<sup>19,20</sup> | José Ferreira Ramos<sup>4</sup> |
Bruno Garcia Luize<sup>21</sup> | Evlyn Márcia Moraes de Leão Novo<sup>22</sup> | Percy Núñez Vargas<sup>19</sup> |
Thiago Sanna Freire Silva<sup>23</sup> | Eduardo Martins Venticinque<sup>24</sup> | Angelo Gilberto Manzatto<sup>25</sup> |
Neidiane Farias Costa Reis<sup>26</sup> | John W. Terborgh<sup>27,28</sup> | Katia Regina Casula<sup>26</sup> |
Euridice N. Honorio Coronado<sup>29,30</sup> | Juan Carlos Montero<sup>4,31</sup> | Jochen Schöngart<sup>8</sup> |
Dairon Cárdenas López<sup>32,†</sup> | Flávia R. C. Costa<sup>14</sup> | Adriano Costa Quaresma<sup>8</sup> |
Charles Eugene Zartman<sup>4</sup> | Timothy J. Killeen<sup>33</sup> | Beatriz S. Marimon<sup>34</sup> |
Ben Hur Marimon-Junior<sup>34</sup> | Rodolfo Vasquez<sup>20</sup> | Bonifacio Mostacedo<sup>35</sup> |
Layon O. Demarchi<sup>8</sup> | Ted R. Feldpausch<sup>10,36</sup> | Rafael L. Assis<sup>37</sup> | Christopher Baraloto<sup>38</sup> |
Julien Engel<sup>15,38</sup> | Pascal Petronelli<sup>39</sup> | Hernán Castellanos<sup>40</sup> | Marcelo Brilhante
de Medeiros<sup>41</sup> | Marcelo Fragomeni Simon<sup>41</sup> | Ana Andrade<sup>42</sup> |
José Luís Camargo<sup>42</sup> | Susan G. W. Laurance<sup>28</sup> | William F. Laurance<sup>28</sup> | Lorena Maniguaje
Rincón<sup>4</sup> | Juliana Schietti<sup>4</sup> | Thaiane R. Sousa<sup>43</sup> | Emanuelle de Sousa Farias<sup>44,45</sup> |
Maria Aparecida Lopes<sup>46</sup> | José Leonardo Lima Magalhães<sup>47,48</sup> |
Henrique Eduardo Mendonça Nascimento<sup>4</sup> | Helder Lima de Queiroz<sup>49</sup> |
Gerardo A. Aymard C.<sup>50</sup> | Roel Brienen<sup>10</sup> | Juan David Cardenas Revilla<sup>4</sup> |
Ima Célia Guimarães Vieira | Bruno Barçante Ladvocat Cintra | Yuri Oliveira Feitosa |
Joost F. Duivenvoorden<sup>53</sup> | Hugo F. Mogollón<sup>54</sup> | Alejandro Araujo-Murakami<sup>55</sup> |
Leandro Valle Ferreira | José Rafael Lozada | James A. Comiskey | |
José Julio de Toledo<sup>59</sup> | Gabriel Damasco<sup>60</sup> | Nállarett Dávila<sup>21</sup> |
Roosevelt García-Villacorta<sup>61,62</sup> | Aline Lopes<sup>63</sup> | Alberto Vicentini<sup>14</sup> |
```

†Deceased 5/1/2022.

Handling editor: Benjamin Blonder

This is an open access article under the terms of the Creative Commons Attribution-NonCommercial-NoDerivs License, which permits use and distribution in any medium, provided the original work is properly cited, the use is non-commercial and no modifications or adaptations are made. © 2022 The Authors. Global Ecology and Biogeography published by John Wiley & Sons Ltd.

and-conditions) on Wiley Online Library for rules of use; OA articles are governed by the applicable Creative Commons License.

4668238, 2023, 1, Downloaded from https://onlinelibrary.wiley.com/doi/10.1111/geb.15396 by Test, Wiley Online Library on [13/01/2023]. See the Terms and Conditions (https://onlinelibrary.wiley.com/terms-and-conditions) on Wiley Online Library for rules of use; OA articles are governed by the applicable Ceravive Commons Licenses

Freddie C. Draper⁶⁴ | Nicolás Castaño Arboleda³² | Fernando Cornejo Valverde⁶⁵ | Alfonso Alonso⁵⁸ | Francisco Dallmeier⁵⁸ | Vitor H. F. Gomes^{66,67} | David Neill⁶⁸ | Daniel P. P. de Aguiar^{69,70} | Luzmila Arroyo⁵⁵ | Fernanda Antunes Carvalho^{14,71} | Fernanda Coelho de Souza^{10,14} | Dário Dantas do Amaral⁶ | Kenneth J. Feeley^{72,73} | Rogerio Gribel⁴ | Marcelo Petratti Pansonato^{4,74} | Jos Barlow⁷⁵ | Erika Berenguer^{75,76} | Joice Ferreira⁴⁸ | Paul V. A. Fine⁷⁷ | Marcelino Carneiro Guedes⁷⁸ | Eliana M. Jimenez⁷⁹ | Juan Carlos Licona³¹ | Maria Cristina Peñuela Mora⁸⁰ | Boris Eduardo Villa Zegarra⁸¹ | Carlos Cerón⁸² | Émile Fonty^{15,83} | Terry W. Henkel⁸⁴ | John Ethan Householder⁷ | Paul Maas¹⁷ | Marcos Silveira⁸⁵ | Juliana Stropp⁸⁶ | Raquel Thomas⁸⁷ | Flávia Machado Durgante^{7,8} | Tim R. Baker¹⁰ | Doug Daly⁸⁸ | Isau Huamantupa-Chuquimaco⁸⁹ | William Milliken⁹⁰ | Toby Pennington^{36,91} | Marcos Ríos Paredes⁹² | Pardo Molina⁹³ | Alfredo Fuentes^{94,95} | Bente Klitgaard⁹⁶ | José Luis Marcelo Peña⁹⁷ | Carlos A. Peres⁹⁸ | Miles R. Silman⁹⁹ | J. Sebastián Tello⁹⁵ | Wegliane Campelo⁵⁹ | Jerome Chave¹⁰⁰ | Anthony Di Fiore^{101,102} | Renato Richard Hilário⁵⁹ | Juan Fernando Phillips¹⁰³ | Gonzalo Rivas-Torres^{102,104} | Tinde R. van Andel^{17,105} | Patricio von Hildebrand¹⁰⁶ | Luciana de Oliveira Pereira³⁶ | Edelcilio Marques Barbosa⁴ | Flávia Rodrigues Barbosa¹⁰⁷ | Luiz Carlos de Matos Bonates⁴ | Rainiellen de Sá Carpanedo¹⁰⁷ | Hilda Paulette Dávila Doza⁹² | Ricardo Zárate Gómez¹⁰⁸ | Therany Gonzales¹⁰⁹ | George Pepe Gallardo Gonzales⁹² | Bruce Hoffman¹¹⁰ | André Braga Junqueira¹¹¹ | Yadvinder Malhi⁷⁶ | Ires Paula de Andrade Miranda⁴ | Linder Felipe Mozombite Pinto⁹² | Adriana Prieto¹¹² | Domingos de Jesus Rodrigues¹⁰⁷ | Agustín Rudas¹¹² | Ademir R. Ruschel⁴⁸ | Natalino Silva¹¹³ | César I. A. Vela¹¹⁴ | Vincent Antoine Vos⁹³ | Stanford Zent¹¹⁵ | Egleé L. Zent¹¹⁵ | Janaína Costa Noronha¹⁰⁷ | Bianca Weiss Albuquerque⁸ | Angela Cano^{1,116} | Yrma Andreina Carrero Márquez¹¹⁷ | Janaina Barbosa Pedrosa Costa⁷⁸ | Bernardo Monteiro Flores¹¹⁸ | David Galbraith¹⁰ | Milena Holmgren¹¹⁹ | Michelle Kalamandeen¹²⁰ | Marcelo Trindade Nascimento¹²¹ | Alexandre A. Oliveira⁷⁴ | Hirma Ramirez-Angulo¹²² | Maira Rocha⁸ | Veridiana Vizoni Scudeller¹²³ | Rodrigo Sierra¹²⁴ | Milton Tirado¹²⁴ | Geertje van der Heijden¹²⁵ | Emilio Vilanova Torre^{122,126} | Corine Vriesendorp¹⁸ | Maihyra Marina Pombo⁴ | Manuel Augusto Ahuite Reategui¹²⁷ | Cláudia Baider^{74,128} | Henrik Balslev¹²⁹ | Sasha Cárdenas¹ | Luisa Fernanda Casas¹ | William Farfan-Rios^{19,95,130} | Cid Ferreira⁴ | Reynaldo Linares-Palomino⁵⁸ | Casimiro Mendoza^{131,132} | Italo Mesones⁷⁷ | Armando Torres-Lezama¹²² | Ligia Estela Urrego Giraldo¹³³ | Daniel Villarroel^{55,134} | Roderick Zagt¹³⁵ | Germaine Alexander Parada⁵⁵ | Miguel N. Alexiades¹³⁶ | Edmar Almeida de Oliveira³⁴ | Karina Garcia-Cabrera⁹⁹ | Lionel Hernandez⁴⁰ | Walter Palacios Cuenca¹³⁷ | Susamar Pansini²⁶ | Daniela Pauletto¹³⁸ | Freddy Ramirez Arevalo¹³⁹ | Adeilza Felipe Sampaio²⁶ | Elvis H. Valderrama Sandoval^{139,140} | Luis Valenzuela Gamarra²⁰ | Hans ter Steege¹⁷ ©

³Department of Ecology and Evolutionary Biology, University of Michigan, Ann Arbor, Michigan, USA

⁴Coordenação de Biodiversidade, Instituto Nacional de Pesquisas da Amazônia - INPA, Manaus, Brazil

⁵Programa Professor Visitante Nacional Sênior na Amazônia – CAPES, Universidade Federal Rural da Amazônia, Belém, Brazil

⁶Coordenação de Botânica, Museu Paraense Emílio Goeldi, Belém, Brazil

⁷Wetland Department, Institute of Geography and Geoecology, Karlsruhe Institute of Technology – KIT, Rastatt, Germany

⁸Ecology, Monitoring and Sustainable Use of Wetlands (MAUA), Instituto Nacional de Pesquisas da Amazônia – INPA, Manaus, Brazil

⁹Centro de Pesquisa Agroflorestal de Roraima, Embrapa Roraima, Boa Vista, Brazil

¹⁰School of Geography, University of Leeds, Leeds, UK

¹¹Grupo de Investigación en Biodiversidad, Medio Ambiente y Salud-BIOMAS, Universidad de las Américas, Quito, Ecuador

 12 Keller Science Action Center, The Field Museum, Chicago, Illinois, USA

¹³Departamento de Botânica, Instituto de Pesquisas Científicas e Tecnológicas do Amapá – IEPA, Macapá, Brazil

¹⁴Coordenação de Pesquisas em Ecologia, Instituto Nacional de Pesquisas da Amazônia – INPA, Manaus, Brazil

¹⁵AMAP, IRD, Cirad, CNRS, INRAE, Université de Montpellier, Montpellier, France

¹⁶Amcel Amapá Florestal e Celulose S.A, Santana, Brazil

 17 Naturalis Biodiversity Center, Leiden, The Netherlands

¹⁸Science and Education, The Field Museum, Chicago, Illinois, USA

¹⁹Herbario Vargas, Universidad Nacional de San Antonio Abad del Cusco, Cusco, Peru

²⁰Jardín Botánico de Missouri, Oxapampa, Peru

²¹Departamento de Biologia Vegetal, Instituto de Biologia, Universidade Estadual de Campinas - UNICAMP, Campinas, Brazil

²²Divisao de Sensoriamento Remoto - DSR, Instituto Nacional de Pesquisas Espaciais - INPE, São José dos Campos, Brazil

²³Biological and Environmental Sciences, University of Stirling, Stirling, UK

²⁴Centro de Biociências, Departamento de Ecologia, Universidade Federal do Rio Grande do Norte, Natal, Brazil

²⁵Departamento de Biologia, Universidade Federal de Rondônia, Porto Velho, Brazil

²⁶Programa de Pós-Graduação em Biodiversidade e Biotecnologia PPG-Bionorte, Universidade Federal de Rondônia, Porto Velho, Brazil

²⁷Department of Biology and Florida Museum of Natural History, University of Florida, Gainesville, Florida, USA

²⁸Centre for Tropical Environmental and Sustainability Science and College of Science and Engineering, James Cook University, Cairns, Queensland, Australia

²⁹Instituto de Investigaciones de la Amazonía Peruana (IIAP), Iquitos, Peru

³⁰School of Geography and Sustainable Development, University of St Andrews, St Andrews, UK

³¹Instituto Boliviano de Investigacion Forestal, Santa Cruz, Bolivia

³²Herbario Amazónico Colombiano, Instituto SINCHI, Bogotá, Colombia

³³Agteca-Amazonica, Santa Cruz, Bolivia

³⁴Programa de Pós-Graduação em Ecologia e Conservação, Universidade do Estado de Mato Grosso, Nova Xavantina, Brazil

³⁵Facultad de Ciencias Agrícolas, Universidad Autónoma Gabriel René Moreno, Santa Cruz, Bolivia

³⁶Geography, College of Life and Environmental Sciences, University of Exeter, Exeter, UK

³⁷Natural History Museum, University of Oslo, Oslo, Norway

3B International Center for Tropical Botany (ICTB) Department of Biological Sciences, Florida International University, Miami, Florida, USA

³⁹Cirad UMR Ecofog, AgrosParisTech, CNRS, INRAE, Univ Guyane, Campus Agronomique, Kourou, France

⁴⁰Centro de Investigaciones Ecológicas de Guayana, Universidad Nacional Experimental de Guayana, Calle Chile, Urbaniz Chilemex, Puerto Ordaz, Venezuela

⁴¹Prédio da Botânica e Ecologia, Embrapa Recursos Genéticos e Biotecnologia, Parque Estação Biológica, Brasilia, Brazil

⁴²Projeto Dinâmica Biológica de Fragmentos Florestais, Instituto Nacional de Pesquisas da Amazônia – INPA, Manaus, Brazil

⁴³Programa de Pós-Graduação em Ecologia, Instituto Nacional de Pesquisas da Amazônia – INPA, Manaus, Brazil

⁴⁴Laboratório de Ecologia de Doenças Transmissíveis da Amazônia (EDTA), Instituto Leônidas e Maria Deane, Manaus, Brazil

⁴⁵Programa de Pós-graduação em Biodiversidade e Saúde, Instituto Oswaldo Cruz - IOC/FIOCRUZ, Rio de Janeiro, Brazil

⁴⁶Instituto de Ciências Biológicas, Universidade Federal do Pará, Belém, Brazil

⁴⁷Programa de Pós-Graduação em Ecologia, Universidade Federal do Pará, Belém, Brazil

⁴⁸Empresa Brasileira de Pesquisa Agropecuária, Embrapa Amazônia Oriental, Belém, Brazil

⁴⁹Diretoria Técnico-Científica, Instituto de Desenvolvimento Sustentável Mamirauá, Estrada do Bexiga, Tefé, Brazil

⁵⁰Programa de Ciencias del Agro y el Mar, Herbario Universitario (PORT), UNELLEZ-Guanare, Guanare, Venezuela

⁵¹Instituto de Biociências – Dept. Botanica, Universidade de Sao Paulo – USP, São Paulo, Brazil

⁵²Programa de Pós-Graduação em Biologia (Botânica), Instituto Nacional de Pesquisas da Amazônia – INPA, Manaus, Brazil

⁵³Institute of Biodiversity and Ecosystem Dynamics, University of Amsterdam, Amsterdam, The Netherlands

- ⁵⁴Endangered Species Coalition, Silver Spring, Maryland, USA
- 55 Museo de Historia Natural Noel Kempff Mercado, Universidad Autónoma Gabriel Rene Moreno, Santa Cruz, Bolivia
- ⁵⁶Facultad de Ciencias Forestales y Ambientales, Instituto de Investigaciones para el Desarrollo Forestal, Universidad de los Andes, Mérida, Venezuela
- 57 Inventory and Monitoring Program, National Park Service, Fredericksburg, Virginia, USA
- ⁵⁸Center for Conservation and Sustainability, Smithsonian Conservation Biology Institute, Washington, DC, USA
- $^{59}\mathrm{Ci}\hat{\mathrm{e}}\mathrm{n}\mathrm{cias}$ Ambientais, Universidade Federal do Amapá, Macapá, Brazil
- ⁶⁰Gothenburg Global Biodiversity Centre, University of Gothenburg, Gothenburg, Sweden
- ⁶¹Programa Restauración de Ecosistemas (PRE), Centro de Innovación Científica Amazónica (CINCIA), Puerto Maldonado, Peru
- ⁶²Peruvian Center for Biodiversity and Conservation (PCBC), Iquitos, Peru
- ⁶³Department of Ecology, Institute of Biological Sciences, University of Brasilia, Brasilia, Brazil
- ⁶⁴Department of Geography and Planning, University of Liverpool, Liverpool, UK
- 65 Andes to Amazon Biodiversity Program, Puerto Maldonado, Peru
- ⁶⁶Escola de Negócios Tecnologia e Inovação, Centro Universitário do Pará, Belém, Brazil
- 67 Environmental Science Program, Geosciences Department, Universidade Federal do Pará, Belém, Brazil
- ⁶⁸Facultad de Ingeniería Ambiental, Universidad Estatal Amazónica, Puyo, Ecuador
- ⁶⁹Procuradoria-Geral de Justiça, Ministério Público do Estado do Amazonas, Manaus, Brazil
- ⁷⁰Coordenação de Dinâmica Ambiental, Instituto Nacional de Pesquisas da Amazônia INPA, Manaus, Brazil
- ⁷¹Departamento de Genética, Ecologia e Evolução, Instituto de Ciências Biológicas, Universidade Federal de Minas Gerais, Belo Horizonte, Brazil
- ⁷²Department of Biology, University of Miami, Coral Gables, Florida, USA
- ⁷³Fairchild Tropical Botanic Garden, Coral Gables, Florida, USA
- ⁷⁴Instituto de Biociências Dept. Ecologia, Universidade de Sao Paulo USP, São Paulo, Brazil
- ⁷⁵Lancaster Environment Centre, Lancaster University, Lancaster, UK
- ⁷⁶Ecosystems Laboratory, Environmental Change Institute, University of Oxford, Oxford, UK
- ⁷⁷Department of Integrative Biology, University of California, Berkeley, California, USA
- ⁷⁸Empresa Brasileira de Pesquisa Agropecuária, Embrapa Amapá, Macapá, Brazil
- ⁷⁹Grupo de Ecología y Conservación de Fauna y Flora Silvestre, Instituto Amazónico de Investigaciones Imani, Universidad Nacional de Colombia sede Amazonia, Leticia. Colombia
- ⁸⁰Ecosistemas Tropicales y Cambio Global, Universidad Regional Amazónica IKIAM, Tena, Ecuador
- ⁸¹Direccíon de Evaluación Forestal y de Fauna Silvestre, Magdalena del Mar, Peru
- 82 Escuela de Biología Herbario Alfredo Paredes, Universidad Central, Quito, Ecuador
- ⁸³Direction régionale de la Guyane, Office national des forêts, Cayenne, French Guiana
- ⁸⁴Department of Biological Sciences, Humboldt State University, Arcata, California, USA
- ⁸⁵Centro de Ciências Biológicas e da Natureza, Universidade Federal do Acre, Rio Branco, Brazil
- ⁸⁶Museo Nacional de Ciencias Naturales (MNCN-CSIC), Madrid, Spain
- ⁸⁷Iwokrama International Centre for Rain Forest Conservation and Development, Georgetown, Guyana
- ⁸⁸New York Botanical Garden, New York, New York, USA
- ⁸⁹Herbario HAG, Universidad Nacional Amazónica de Madre de Dios (UNAMAD), Puerto Maldonado, Peru
- ⁹⁰Department for Ecosystem Stewardship, Royal Botanic Gardens, Kew, Richmond, UK
- ⁹¹Tropical Diversity Section, Royal Botanic Garden Edinburgh, Edinburgh, UK
- ⁹²Servicios de Biodiversidad EIRL, Iquitos, Peru
- 93 Instituto de Investigaciones Forestales de la Amazonía, Universidad Autónoma del Beni José Ballivián, Campus Universitario Final, Riberalta, Bolivia
- 94 Herbario Nacional de Bolivia, Universitario UMSA, La Paz, Bolivia
- ⁹⁵Center for Conservation and Sustainable Development, Missouri Botanical Garden, St. Louis, Missouri, USA
- ⁹⁶Department for Accelerated Taxonomy, Royal Botanic Gardens, Kew, Richmond, UK
- ⁹⁷Grupo de Investigación para el Monitoreo de la Biodiversidad, Universidad Nacional de Jaén, Cajamarca, Peru
- $^{98}\mbox{School}$ of Environmental Sciences, University of East Anglia, Norwich, UK
- 99Biology Department and Center for Energy, Environment and Sustainability, Wake Forest University, Winston-Salem, North Carolina, USA
- ¹⁰⁰Laboratoire Evolution et Diversité Biologique, CNRS and Université Paul Sabatier, UMR 5174 EDB, Toulouse, France
- 101 Department of Anthropology, University of Texas at Austin, Austin, Texas, USA
- 102 Estación de Biodiversidad Tiputini, Colegio de Ciencias Biológicas y Ambientales, Universidad San Francisco de Quito-USFQ, Quito, Ecuador
- ¹⁰³Fundación Puerto Rastrojo, Bogotá, Colombia
- ¹⁰⁴Department of Wildlife Ecology and Conservation, University of Florida, Gainesville, Florida, USA
- ¹⁰⁵Biosystematics Group, Wageningen University, Wageningen, The Netherlands
- ¹⁰⁶Fundación Estación de Biología, Bogotá, Colombia

- 108 PROTERRA, Instituto de Investigaciones de la Amazonía Peruana (IIAP), Iquitos, Peru
- ¹⁰⁹ACEER Foundation, Puerto Maldonado, Peru
- ¹¹⁰Amazon Conservation Team, Arlington, Virginia, USA
- ¹¹¹Institut de Ciència i Tecnologia Ambientals, Universitat Autònoma de Barcelona, Barcelona, Spain
- ¹¹²Instituto de Ciencias Naturales, Universidad Nacional de Colombia, Bogotá, Colombia
- ¹¹³Instituto de Ciência Agrárias, Universidade Federal Rural da Amazônia, Belém, Brazil
- ¹¹⁴Escuela Profesional de Ingeniería Forestal, Universidad Nacional de San Antonio Abad del Cusco, Puerto Maldonado, Peru
- ¹¹⁵Laboratory of Human Ecology, Instituto Venezolano de Investigaciones Científicas IVIC, Caracas, Venezuela
- ¹¹⁶Cambridge University Botanic Garden, Cambridge University, Cambridge, UK
- ¹¹⁷Programa de Maestria de Manejo de Bosques, Universidad de los Andes, Mérida, Venezuela
- ¹¹⁸Postgraduate Program in Ecology, Federal University of Santa Catarina, Florianópolis, Brazil
- ¹¹⁹Resource Ecology Group, Wageningen University & Research, Wageningen, The Netherlands
- ¹²⁰School of Earth, Environment and Society, McMaster University, Hamilton, Ontario, Canada
- ¹²¹Laboratório de Ciências Ambientais, Universidade Estadual do Norte Fluminense, Campos dos Goytacazes, Brazil
- 122 Instituto de Investigaciones para el Desarrollo Forestal (INDEFOR), Universidad de los Andes, Mérida, Venezuela
- ¹²³Instituto de Ciências Biológicas, Departamento de Biologia, Universidade Federal do Amazonas UFAM, Manaus, Brazil
- ¹²⁴GeoIS, Quito, Ecuador
- ¹²⁵Faculty of Social Sciences, University of Nottingham, Nottingham, UK
- 126Wildlife Conservation Society (WCS), New York, New York, USA
- ¹²⁷Medio Ambiente, PLUSPRETOL, Iquitos, Peru
- ¹²⁸The Mauritius Herbarium, Agricultural Services, Ministry of Agro-Industry and Food Security, Reduit, Mauritius
- ¹²⁹Department of Biology, Aarhus University, Aarhus, Denmark
- ¹³⁰Living Earth Collaborative, Washington University in Saint Louis, St. Louis, Missouri, USA
- ¹³¹Escuela de Ciencias Forestales (ESFOR), Universidad Mayor de San Simon (UMSS), Cochabamba, Bolivia
- ¹³²FOMABO, Manejo Forestal en las Tierras Tropicales de Bolivia, Cochabamba, Bolivia
- ¹³³Departamento de Ciencias Forestales, Universidad Nacional de Colombia, Medellín, Colombia
- ¹³⁴Fundación Amigos de la Naturaleza (FAN), Santa Cruz, Bolivia
- ¹³⁵Tropenbos International, Ede, The Netherlands
- ¹³⁶School of Anthropology and Conservation, University of Kent, Canterbury, UK
- ¹³⁷Herbario Nacional del Ecuador, Universidad Técnica del Norte, Quito, Ecuador
- ¹³⁸Instituto de Biodiversidade e Florestas, Universidade Federal do Oeste do Pará, Santarém, Brazil
- ¹³⁹Facultad de Biologia, Universidad Nacional de la Amazonia Peruana, Iquitos, Peru
- ¹⁴⁰Department of Biology, University of Missouri, St. Louis, Missouri, USA

Correspondence

Diego F. Correa, Laboratorio de Ecología de Bosques Tropicales y Primatología, Universidad de los Andes, Carrera 1 # 18A-10, Bogotá, DC, 111711, Colombia. Email: diegofelipecorrea@gmail.com; d.correagomez@uq.edu.au

Funding information

Brazilian Program for Biodiversity Research; Departamento Administrativo de Ciencia, Tecnología e Innovación (COLCIENCIAS), Grant/Award Number: Convocatoria 529 para estudios de doctorado en el exterior; Faculty of Sciencies, Universidad de los Andes, Grant/ Award Number: INV-2021-128-2268: Fundação de Amparo à Pesquisa do Estado do Amazonas: National Institute for Amazonian Biodiversity

Abstract

Aim: To investigate the geographic patterns and ecological correlates in the geographic distribution of the most common tree dispersal modes in Amazonia (endozoochory, synzoochory, anemochory and hydrochory). We examined if the proportional abundance of these dispersal modes could be explained by the availability of dispersal agents (disperser-availability hypothesis) and/or the availability of resources for constructing zoochorous fruits (resource-availability hypothesis).

Time period: Tree-inventory plots established between 1934 and 2019.

Major taxa studied: Trees with a diameter at breast height (DBH) ≥ 9.55 cm.

Location: Amazonia, here defined as the lowland rain forests of the Amazon River basin and the Guiana Shield.

Methods: We assigned dispersal modes to a total of 5433 species and morphospecies within 1877 tree-inventory plots across terra-firme, seasonally flooded, and permanently flooded forests. We investigated geographic patterns in the proportional abundance of dispersal modes. We performed an abundance-weighted mean pairwise **Results:** Anemochory was significantly, positively associated with mean annual wind speed, and hydrochory was significantly higher in flooded forests. Dispersal modes did not consistently show significant associations with the availability of resources for constructing zoochorous fruits. A lower dissimilarity in dispersal modes, resulting from a higher dominance of endozoochory, occurred in terra-firme forests (excluding podzols) compared to flooded forests.

Main conclusions: The disperser-availability hypothesis was well supported for abiotic dispersal modes (anemochory and hydrochory). The availability of resources for constructing zoochorous fruits seems an unlikely explanation for the distribution of dispersal modes in Amazonia. The association between frugivores and the proportional abundance of zoochory requires further research, as tree recruitment not only depends on dispersal vectors but also on conditions that favour or limit seedling recruitment across forest types.

KEYWORDS

Amazonian rain forests, anemochory, dispersal agents, disperser-availability hypothesis, endozoochory, flooded forests, hydrochory, resource-availability hypothesis, synzoochory, terra-firme forests

1 | INTRODUCTION

Seed dispersal is an essential ecological process (Howe & Smallwood, 1982; Jordano, 1995) that drives forest regeneration (Tabarelli & Peres, 2002; Wunderle, 1997) and can partly explain the spatial distribution of plants (Muller-Landau et al., 2008; Nathan & Muller-Landau, 2000). Through biotic (i.e., animals) and abiotic (i.e., wind, water, gravity) dispersal agents (Howe & Smallwood, 1982; Van der Pijl, 1982), plants can reach suitable habitat patches where they can establish (e.g., forest gaps or areas with particular soil types; Howe & Smallwood, 1982), avoiding the negative densitydependent effects that occur in proximity to parental plants (Comita et al., 2014; Connell, 1971; Janzen, 1970). The geographic distribution of tree dispersal modes (e.g., endozoochory and synzoochory, in which seeds are internally and externally dispersed by frugivores, respectively, as well as anemochory and hydrochory, in which seeds are dispersed by wind and water, respectively; Van der Pijl, 1982) is associated with other important components of biodiversity and ecosystem functioning. For instance, many large hardwood trees have large seeds dispersed by vertebrates (Aldana et al., 2017; Bello et al., 2015), and as a result, defaunation can decrease the recruitment of these trees and lead to the reduction of carbon stocks in tropical forests (Bello et al., 2015; Peres et al., 2016). Examining the underlying factors in the geographic distribution of tree dispersal modes can help to unravel the drivers of plant recruitment and biodiversity in the tropics.

Several geographic patterns of tree dispersal modes have been documented. Globally, the proportion of zoochory is highest in tropical areas (Chen et al., 2017; Moles et al., 2007). Within the tropics and

subtropics, rainfall has been positively associated with the proportion of zoochory (Almeida-Neto et al., 2008; Butler et al., 2007; Correa et al., 2015; Tabarelli et al., 2003), and in the Neotropics, the dominance of endozoochory has been found to be higher in terra-firme forests compared to flooded forests (Umaña et al., 2011, 2018). Rainfall has been negatively associated with the proportion of abiotic dispersal modes (Correa et al., 2015; Massi et al., 2017; Tabarelli et al., 2003), while latitude (Chen et al., 2017; Moles et al., 2007), elevation (Albert et al., 2018; Chapman et al., 2016; Tovar et al., 2020), and hunting intensity (Nunez-Iturri et al., 2008; Peres et al., 2016; Terborgh et al., 2008; Wright et al., 2007) have been positively associated with their proportion. The ecological explanations of these patterns are still being discussed (Albert et al., 2018; Aldana et al., 2017; Carvalho et al., 2022; Chapman et al., 2016; Chen et al., 2017; Correa et al., 2015; Henneron et al., 2019; Massi et al., 2017; Peres et al., 2016; Tovar et al., 2020; Umaña et al., 2018; Vasconcelos et al., 2021).

Several non-mutually exclusive ecological hypotheses might explain the geographic patterns of tree dispersal modes. We focus on two of them: (a) the disperser-availability hypothesis, and (b) the resource-availability hypothesis. According to the disperser-availability hypothesis, the proportion of trees exhibiting a particular dispersal mode is associated with the availability of dispersal agents. Current geographic evidence has shown that in Neotropical forests the proportion of endozoochorous trees is positively associated with the biomass of primates (Correa et al., 2015), the proportion of anemochory with the occurrence of strong winds (Correa et al., 2015; Wright et al., 2016) and the proportion of hydrochorous trees with the presence of water bodies (Correa et al., 2015; Umaña et al., 2018). Based on the resource-availability hypothesis, the proportion of zoochorous

trees, which have fruits that, in general, are metabolically more costly to plants compared to abiotically dispersed trees (because of having larger seeds and more nutritious fleshy structures that attract frugivores; Chen et al., 2017), increases in areas with high availability of resources for constructing zoochorous fruits (i.e., in areas with high and constant air temperature, high and constant water availability from rainfall, and fertile soils; Correa et al., 2015; Tabarelli et al., 2003; Willson et al., 1989). The broad-scale positive association between the proportion of zoochory and rainfall has been widely documented (Almeida-Neto et al., 2008; Butler et al., 2007; Correa et al., 2015; Tabarelli et al., 2003), but evidence supporting the role of air temperature or soil fertility in driving these patterns is still limited (Correa et al., 2015; Hughes et al., 1993; Willson et al., 1989).

With nearly 6 million km², Amazonia holds the largest tracts of relatively intact rain forests globally (Venter et al., 2016) and may contain more than 15,000 tree species (ter Steege et al., 2013, 2020). An examination of the patterns of tree dispersal modes and their ecological correlates, however, has not yet been undertaken in Amazonia. Recent studies show that ecological processes in the region can be explained by variations in climate and soils (Malhi et al., 2004; Quesada et al., 2012). The geographic distribution of dispersal modes in Amazonia could be also linked to the variation in dispersal agents and resources for constructing zoochorous fruits.

Using the largest database of tree-inventory plots in Amazonia [i.e., 1877 plots with 1,065,407 individuals corresponding to 5613 species and morphospecies; Amazon Tree Diversity Network (ATDN), 2020; ter Steege et al., 2020], we investigated the geographic patterns and ecological correlates in the distribution of the most common tree dispersal modes in the region (endozoochory, synzoochory, anemochory, hydrochory). We also examined if the proportional abundance of these dispersal modes could be explained by (a) the availability of dispersal agents (disperser-availability hypothesis) and/or (b) the availability of resources for constructing zoochorous fruits (resource-availability hypothesis). Based on the disperser-availability hypothesis, the proportion of endozoochorous trees would be positively associated with the availability of frugivorous primates (using them as a proxy of all frugivorous animals), the proportion of anemochorous trees with wind speed, and the proportion of hydrochorous trees with flooded forests. Based on the resource-availability hypothesis, the proportion of zoochorous trees would increase in areas with fewer restrictions for constructing zoochorous fruits, which would occur in areas with high and constant air temperature, high and constant water availability from rainfall, and fertile soils. Our analysis provides baseline information on the geographic patterns, ecological correlates, and possible environmental causes of the geographic distribution of the main dispersal modes in Amazonia, with implications for the conservation and management of its unique biodiversity.

2 | METHODS

We used tree-inventory plots with a standard tree-sampling methodology in Amazonia, here defined as the lowland rain forests of the

Amazon River basin and the Guiana Shield. We selected plots where sampled trees had a minimum diameter at breast height (DBH; usually measured at 1.30 m aboveground) ≥ 9.55 cm. This led to a total of 1877 tree-inventory plots over a wide range of environmental conditions (Table 1). Of these plots, most were 1 ha (1282 plots), 490 had less area and 105 had more area. The plots were located across six Amazonian regions: central Amazonia (CA), eastern Amazonia (EA), Guiana Shield (GS), north-western Amazonia (NWA), southern Amazonia (SA) and south-western Amazonia (SWA), and included terra-firme forests and flooded forests. Terra-firme forests corresponded to white-sand podzol forests (PZ), terra-firme forests on the Brazilian Shield (TFBS), terra-firme forests on the Guiana Shield (TFGS), and terra-firme forests on the Pebas Formation (TFPB). The classification of terra-firme forests accounted for lithological differences that have been associated with the evolution of biodiversity in Amazonia (Hoorn et al., 2010; ter Steege et al., 2000). Flooded forests corresponded to seasonally flooded igapó forests (IG) along blackwater rivers, seasonally flooded várzea forests (VA) along whitewater rivers, and permanently flooded swamp forests (SW) (Figure 1).

We assigned a dispersal mode (anemochory, endozoochory, explosive dehiscence, hydrochory, myrmecochory, synzoochory or unassisted) to each species, based on the observation of diaspore morphology in herbaria exsiccates (virtual herbaria of the Chicago Botanic Garden CHIC, Instituto Amazónico de Investigaciones Científicas COAH, Universidad Nacional de Colombia COL, Royal Botanic Gardens K and The New York Botanical Garden NY) and information found in the scientific literature (Gentry & Vasquez, 1993; Stevenson et al., 2000; Van Roosmalen, 1985). Following Correa-Gómez et al. (2013) and Correa et al. (2015), anemochory was assigned to diaspores without fleshy structures that are reported to or can be dispersed by wind (i.e., having wings, kapok, or tufts of hair; Table 2). Endozoochory was assigned to diaspores with fleshy structures and mimetic seeds with seeds usually narrower than 2 cm, which are reported to or can be swallowed by frugivores in Neotropical forests including large primates, such as ateline monkeys (Fuzessy et al., 2018; Peres & Van Roosmalen, 2002; Stevenson et al., 2005). Explosive dehiscence was assigned to diaspores without fleshy structures that release seeds explosively. Hydrochory was assigned to diaspores without fleshy structures and with floating abilities that are reported to or can be dispersed by water, and with no obvious morphological adaptations to wind dispersal. Myrmecochory was assigned to diaspores with small seeds and associated elaiosomes. Synzoochory was assigned to fleshy or non-fleshy diaspores with seeds wider than 2 cm, which are not commonly ingested by frugivores but can be externally transported by rodents, bats and primates in Neotropical forests (Fuzessy et al., 2018; Jansen et al., 2012). The unassisted category included diaspores without any of the previous character combinations or any reported dispersal mode.

We also assigned dispersal modes to morphospecies identified to the genus level if no variation in dispersal modes was found for species within genera. Dispersal modes were assigned to a total of 1,019,946 individuals corresponding to 5433 species and morphospecies (i.e.,

TABLE 1 Average and range of continuous variables included for the development of generalized linear models (GLMs) based on 1877 tree-inventory plots established in Amazonia

Variables	Variable abbreviation	Average	Range
Proportional abundance of endozoochory (%)		58.4	0-98.1
Proportional abundance of synzoochory (%)		14.7	0-97.8
Proportional abundance of anemochory (%)		9.5	0-96.6
Proportional abundance of hydrochory (%)		3.9	0-66.6
Elevation (m a.s.l.)		148	0-976
Latitude (°)		2.85	17.1 S-8.2 N
Longitude (°)		61.3 W	78.8 W-46.1 W
Mean annual wind speed (m/s)	WS	1.3	0.7-3.1
Biomass of frugivorous primates (kg/km²)	BFP	112.2	12.2-408.7
Mean annual temperature (°C)	MAT	26.1	21.9-27.7
Annual range of temperature (°C)	ART	11.9	8.8-20.8
Mean annual precipitation (mm)	MAP	2364	742-4285
Precipitation seasonality (CV)	PS	49.5	12.4-87.2
Soil cation exchange capacity (cmol _c /kg)	CEC	11.2	4.6-36
Aboveground coarse woody biomass productivity (Mg C /ha/year)	AGWBP	5.6	4.2-7.9
	Proportional abundance of endozoochory (%) Proportional abundance of synzoochory (%) Proportional abundance of anemochory (%) Proportional abundance of hydrochory (%) Elevation (m a.s.l.) Latitude (°) Longitude (°) Mean annual wind speed (m/s) Biomass of frugivorous primates (kg/km²) Mean annual temperature (°C) Annual range of temperature (°C) Mean annual precipitation (mm) Precipitation seasonality (CV) Soil cation exchange capacity (cmol _c /kg) Aboveground coarse woody biomass productivity	Proportional abundance of endozoochory (%) Proportional abundance of synzoochory (%) Proportional abundance of anemochory (%) Proportional abundance of hydrochory (%) Elevation (m a.s.l.) Latitude (°) Longitude (°) Mean annual wind speed (m/s) Biomass of frugivorous primates (kg/km²) Mean annual temperature (°C) MAT Annual range of temperature (°C) MAT Mean annual precipitation (mm) MAP Precipitation seasonality (CV) PS Soil cation exchange capacity (cmol _c /kg) AGWBP	Proportional abundance of endozoochory (%) Proportional abundance of synzoochory (%) Proportional abundance of anemochory (%) Proportional abundance of anemochory (%) Proportional abundance of hydrochory (%) Proportional abundance of hydrochory (%) Elevation (m a.s.l.) Latitude (°) Longitude (°) Mean annual wind speed (m/s) Biomass of frugivorous primates (kg/km²) Mean annual temperature (°C) MAT Annual range of temperature (°C) ART 11.9 Mean annual precipitation (mm) MAP 2364 Precipitation seasonality (CV) PS 49.5 Soil cation exchange capacity (cmol _c /kg) CEC 11.2 Aboveground coarse woody biomass productivity AGWBP 5.6

Note: CV = coefficient of variation of precipitation seasonality. Units are shown in parentheses. The biomass of frugivorous primates (BFP) was calculated for 25 sites.

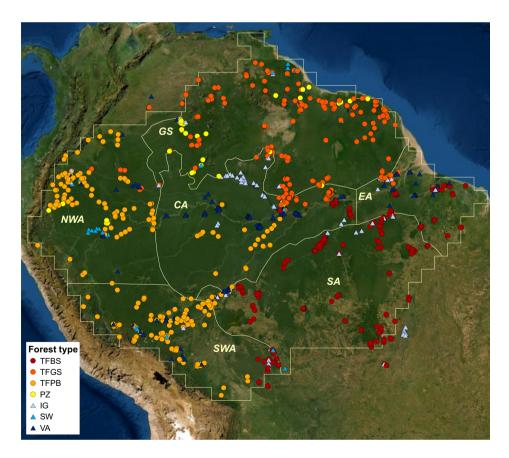


FIGURE 1 Location of 1877 tree-inventory plots within Amazonian regions classified by forest type. Terra-firme forests represented by circles: white-sand podzol forests (PZ), terra-firme forests on the Brazilian Shield (TFBS), terra-firme forests on the Guiana Shield (TFGS), terra-firme forests on the Pebas Formation (TFPB). Flooded forests represented by triangles: seasonally flooded igapó forests (IG), seasonally flooded várzea forests (VA) and permanently flooded swamp forests (SW). Amazonian regions: central Amazonia (CA), eastern Amazonia (EA), Guiana Shield (GS), north-western Amazonia (NWA), southern Amazonia (SA) and south-western Amazonia (SWA).

TABLE 2 Classification of dispersal modes following Correa-Gómez et al. (2013) and Correa et al. (2015)

Dispersal mode	Description
Anemochory	Diaspores without fleshy structures that are reported to or can be dispersed by wind (i.e., having wings, kapok, or tufts of hair)
Endozoochory	Diaspores with fleshy structures and mimetic seeds with seeds usually narrower than 2 cm
Explosive dehiscence	Diaspores without fleshy structures that release seeds explosively
Hydrochory	Diaspores without fleshy structures and with floating abilities that are reported to or can be dispersed by water, and with no obvious morphological adaptations to wind dispersal
Myrmecochory	Diaspores with small seeds and associated elaiosomes
Synzoochory	Fleshy or non-fleshy diaspores with seeds wider than 2 cm
Unassisted	Diaspores without any of the previous character combinations or any reported dispersal mode

96 and 97% of total individuals and species/morphospecies within the 1877 plots, respectively).

Our analyses were based on the most common dispersal modes found in the tree-inventory plots, corresponding to two biotic dispersal modes (endozoochory and synzoochory) and two abiotic dispersal modes (anemochory and hydrochory). These dispersal modes represented 87 and 92% of total individuals and species/morphospecies among plots, respectively, with the highest percentage for endozoochory (i.e., 61 and 68% of total individuals and species/morphospecies, respectively), followed by synzoochory, anemochory and hydrochory (i.e., 14 and 7%, 9 and 13%, 3 and 4% of total individuals and species/morphospecies for synzoochory, anemochory and hydrochory, respectively).

2.1 Response and explanatory variables

As the response variable, we used the proportional abundance of dispersal modes per plot (i.e., the percentage of endozoochory, synzoochory, anemochory and hydrochory based on the total number of individuals per plot). To test the disperser-availability hypothesis, we used three variables representing the availability of dispersal agents, corresponding to the availability of frugivorous primates (i.e., the biomass of frugivorous primates), wind (i.e., mean annual wind speed), and water (i.e., forest types that flood seasonally such as IG and VA, and that are permanently flooded such as SW). We obtained the biomass of frugivorous primates (BFP), as a proxy of all frugivorous animals that would influence the proportional abundance of endozoochory, from 154 sites (Stevenson, 2016). We assigned the BFP to a subset of 110 tree-inventory plots (out of the selected 1877 tree plots) by averaging the biomass values within a 20-km buffer centred in each plot classified by forest type. To avoid pseudoreplication, we averaged response and explanatory variables among nearby plots (i.e., clusters of plots within 20km of each other classified by forest type that are assumed to share frugivorous primate communities), leading to a subanalysis with 25 sites. The biomass of other key taxonomic groups of frugivores, such as tapirs, scatter-hoarding

rodents, birds, bats and fishes, was not available and thus not included in the present study; however, primates are a key taxonomic group for seed dispersal in the Neotropics (Fuzessy et al., 2016; Link & Di Fiore, 2006). We obtained the mean annual wind speed, which could influence the proportional abundance of anemochory, from the WorldClim v.2 dataset at a 1-km spatial resolution (Fick & Hijmans, 2017) for each plot. We obtained flooded forest types from direct observations for each plot.

To test the resource-availability hypothesis, we obtained climatic and soil fertility variables from rasters at a 1-km spatial resolution for each plot. These variables represent the availability of resources for constructing zoochorous fruits (i.e., high and constant air temperature, high and constant water availability from rainfall, and fertile soils: Correa et al., 2015: Tabarelli et al., 2003: Willson et al., 1989). Climatic variables corresponded to the mean annual temperature (MAT), annual range of temperature (ART), mean annual precipitation (MAP) and precipitation seasonality (PS) obtained from the WorldClim v.2 datasets (Fick & Hijmans, 2017). Soil fertility was measured in terms of the soil cation exchange capacity (CEC) at a depth of 0-1 m, obtained from the SoilGrids datasets (Hengl et al., 2017). We also included forest types as a proxy of soil fertility (where PZ, IG and SW are considered to have low soil fertility, TFGS and TFBS intermediate soil fertility, and TFPB and VA high soil fertility).

To account for the potential effects of forest productivity on the geographic distribution of dispersal modes, we obtained the aboveground coarse woody biomass productivity (AGWBP) from a raster at a 0.5° spatial resolution for each plot (Coelho de Souza et al., 2019; Malhi et al., 2004). The AGWBP is considered proportional to the total aboveground wood productivity and has been found to be positively correlated with litterfall production (Malhi et al., 2004).

2.2 General geographic patterns

We created maps to visualize the geographic distribution of endozoochory, synzoochory, anemochory and hydrochory, by averaging the proportional abundance of dispersal modes among plots within a

4° x 4° grid. We examined changes in dispersal modes among forest types through boxplots. To detect statistically significant differences among forest types, we created homogeneous subsets based on multiple comparison tests (Fisher's least significant difference procedure with Bonferroni corrections) following Kruskal–Wallis tests. Maps were developed in ArcGIS v. 10.7.1. Statistical analyses were undertaken in the software environment R v. 4.1.3 (R Core Team, 2022). The package "agricolae" (de Mendiburu, 2020) was used to create homogeneous subsets in boxplots.

The degree of similarity in dispersal modes among forest types was evaluated using an abundance-weighted mean pairwise distance (MPD) test (Tucker et al., 2017). MPD is a metric used to determine the degree of similarity in a given trait (in this case, dispersal mode) across species. We used the Gower dissimilarity coefficient (Podani, 1999) to calculate trait dissimilarity. We calculated MPD for all plots and conducted a null model analysis to standardize the metric [standardized effect size (SES) MPD] across plots with different species richness. The null model consisted of shuffling trait values (dispersal modes) 999 times across the entire dataset and re-calculating MPD. Then, we calculated the SES MPD by subtracting the mean of the null distribution from the observed value and dividing it by the standard deviation. Negative SES MPD indicates that the differences in dispersal modes within a given plot are lower than expected given the observed species richness (i.e., a clustering in dispersal modes), while positive SES MPD indicates the opposite (i.e., a higher dissimilarity in dispersal modes). We fit regression lines to illustrate the changes in SES MPD as a function of latitude and longitude. We also examined changes in the SES MPD values among regions and forest types through boxplots. To detect statistically significant differences among regions and forest types, we created homogeneous subsets based on multiple comparison tests (Fisher's least significant difference procedure with Bonferroni corrections) following Kruskal-Wallis tests. Analyses were undertaken in the software environment R v. 4.1.3. The package "FD" (Laliberté et al., 2020) was used to construct the dissimilarity matrix of dispersal modes, the package "picante" (Kembel et al., 2010) was used to calculate the MPD in dispersal modes per plot, and the package "agricolae" (de Mendiburu, 2020) was used to create the homogeneous subsets in boxplots.

2.3 | Disperser-availability and resource-availability hypotheses

We fit generalized linear models (GLMs) to explain the proportional abundance of dispersal modes as a function of the availability of dispersal agents and the availability of resources for constructing zoochorous fruits. The potential effect of forest productivity on the geographic distribution of dispersal modes was tested by including AGWBP. First, we fit GLMs using all plots and all variables but without including the biomass of frugivorous primates, which was only calculated for 25 sites. The inclusion of all variables in the GLMs allowed the evaluation of the two tested hypotheses (disperser-availability

hypothesis and resource-availability hypothesis) as well as the direct comparison of the effect of each variable on the geographic distribution of dispersal modes. Then, we fit GLMs using the 25 sites that were assumed to share frugivorous primate communities and all variables. We applied a GLM framework because it offers the advantage of accounting for the mean-variance relationship in the response variables and increasing the statistical power of tests when the response variables have low variance, aspects that are often overlooked in the traditional distance-based multivariate analysis methods (Wang et al., 2012). To achieve this, a single GLM was fit to each response variable with a common set of predictor variables, and a resampling method was used to test for significant associations with the explanatory variables at both the community level and at each response variable level. A negative binomial regression model was specified to account for a quadratic mean-variance relationship and the log-linear relationship between dispersal modes and the explanatory continuous variables, after checking for the absence of obvious patterns in each of the GLM residuals. To account for the correlation between dispersal modes, we tested the significance of explanatory variables by resampling 999 times (based on the probability integral transform PIT-trap resampling method) and using a Wald statistic (Warton, 2011). First, we tested the significance at the community level, and then, for each response variable using univariate tests. The PIT-trap resampling method does not assume an identical distribution of residuals and offers reliable Type I error rates from bootstrapped residuals (Warton et al., 2017). We checked for collinearity in GLMs using a variance inflation factor (VIF), which measures how much the variance of an independent variable is inflated by its correlation with another independent variable. When GLMs were collinear, we undertook a backward elimination procedure by sequentially removing variables with VIF higher than 5 until regression models showed little collinearity. We found little collinearity in the GLMs based on total plots. In the GLMs that included the biomass of frugivorous primates, we eliminated the variables representing region and forest type, which showed high collinearity (Supporting Information Tables S3 and S4). Analyses were undertaken in the software environment R v. 4.1.3 using the package "mvabund" (Wang et al., 2012). We additionally fit a locally weighted regression (Loess) model to visualize the variation of endozoochory as a function of the BFP, using the software environment R v. 4.1.3 (R Core Team, 2022).

3 | RESULTS

3.1 | General geographic patterns

Both endozoochory and anemochory increased southward and westward, while both synzoochory and hydrochory increased northward and eastward (Figure 2, Supporting Information Figures S1 and S2). A higher dissimilarity in dispersal modes per plot was found towards the north and east (Figure 3a,b), with significantly higher SES MPD values in eastern Amazonia (EA) and the Guiana Shield (GS) (Figure 3c), as well as in flooded and podzol (PZ) forests (Figure 3d).

associations were found between endozoochory and the biomass of frugivorous primates (BFP; Figure 4, Supporting Information Table S5), despite the initial positive correlation between these variables (Supporting Information Figure S4).

3.2 | Disperser-availability hypothesis

Anemochory was significantly, positively associated with mean annual wind speed (WS) and hydrochory was significantly higher in flooded forests, with a maximum coefficient in the seasonally flooded igapó (IG) and várzea (VA) forests (Table 3). No significant

3.3 | Resource-availability hypothesis

Endozoochory was significantly, positively associated with mean annual precipitation (MAP), precipitation seasonality (PS) and annual

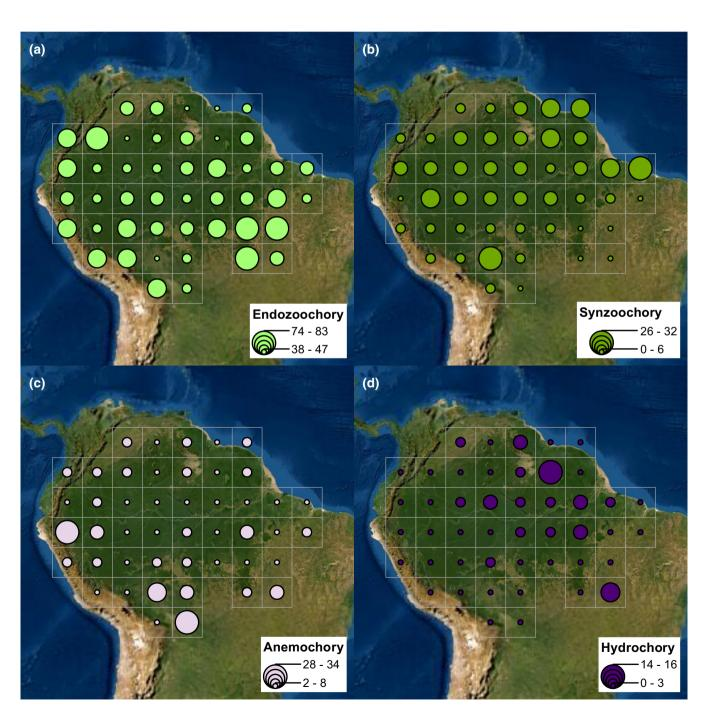


FIGURE 2 Average proportional abundance of dispersal modes (%) within a $4^{\circ} \times 4^{\circ}$ grid across Amazonia based on 1877 tree-inventory plots. (a) Endozoochory, (b) synzoochory, (c) anemochory and (d) hydrochory.

4668238, 2023, 1, Downloaded from https://onlinelibrary.wiley.com/doi/10.1111/geb.13596 by Test, Wiley Online Library on [13/01/2023]. See the Terms

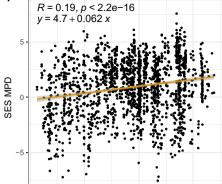
and Conditions (https://onlinelibrary.wiley.com/terms

and-conditions) on Wiley Online Library for rules of use; OA articles are governed by the applicable Creative Commons License.

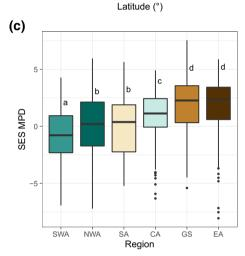
R = 0.34, p < 2.2e-16y = 1.3 + 0.15 x

(a)

SES MPD



-50



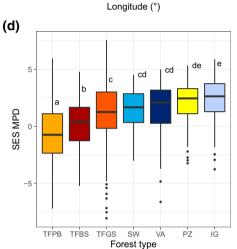


FIGURE 3 Regression lines on the similarity of tree dispersal modes (standardized effect size mean pairwise distance, SES MPD) as a function of (a) latitude and (b) longitude. Boxplots illustrating the similarity of dispersal modes (SES MPD) among (c) regions and (d) forest types. Regions: central Amazonia (CA), eastern Amazonia (EA), Guiana Shield (GS), north-western Amazonia (NWA), southern Amazonia (SA) and south-western Amazonia (SWA). Forest types: white-sand podzol forests (PZ), terra-firme forests on the Brazilian Shield (TFBS), terra-firme forests on the Guiana Shield (TFGS), terra-firme forests on the Pebas Formation (TFPB), igapó forests (IG), várzea forests (VA), swamp forests (SW). Lower-case letters show homogeneous subsets based on multiple comparison tests (Fisher's least significant difference procedure with Bonferroni corrections) following Kruskal-Wallis tests.

range of temperature (ART), as well as significantly, negatively associated with soil cation exchange capacity (CEC) (Table 3). Synzoochory was significantly, positively associated with mean annual temperature (MAT) and MAP and was significantly, negatively associated with ART. Anemochory was significantly, positively associated with ART and more fertile soils in terms of CEC, as well as negatively associated with MAP and PS.

Using the terra-firme forests on the Brazilian Shield (TFBS) as a reference level for statistical analyses, endozoochory was significantly higher in terra-firme forests on the Pebas Formation (TFPB) and significantly lower in igapó (IG), podzol (PZ), and swamp (SW) forests (Table 3). Synzoochory was significantly higher in SW and significantly lower in PZ and IG. Anemochory was significantly higher in PZ, SW, and IG. Boxplots show the variation in dispersal modes among forest types (Figure 5).

Synzoochory and anemochory were significantly, positively associated with aboveground coarse woody biomass productivity (AGWBP), while endozoochory was significantly, negatively associated with this variable.

4 | DISCUSSION

4.1 | Disperser-availability hypothesis

Our analyses suggest that dispersal agents are important factors shaping the proportional abundance of anemochory and hydrochory (Table 3). Agreeing with other studies undertaken in tropical forests, anemochory was significantly, positively associated with mean annual wind speed (Correa et al., 2015) and hydrochory was significantly higher in seasonally or permanently flooded forests (Correa et al., 2015; Umaña et al., 2018). Our results suggest that changes in wind speed resulting from climate change (Kling & Ackerly, 2020) could alter the dispersal and recruitment of anemochorous trees. Likewise, decreases in the intensity and extent of flooding regimes resulting from climate change (Arnell & Gosling, 2013; Langerwisch et al., 2013) or the construction of dams (Schöngart et al., 2021; Timpe & Kaplan, 2017) could alter the dispersal and recruitment of hydrochorous trees.

TABLE 3 Statistically significant variables associated with the proportional abundance of dispersal modes (%) in Amazonia (ordered by decreasing Wald value) based on 1877 tree-inventory plots

Dispersal mode	Variable	Coefficient	Wald value
Endozoochory	Igapó (IG)	-2.47×10^{-1}	8.65***
	Mean annual wind speed (WS)	-1.48×10^{-1}	6.76***
	Podzol (PZ)	-2.35×10^{-1}	6.15
	Mean annual precipitation (MAP)	9.89×10^{-5}	5.32 ^{**}
	Precipitation seasonality (PS)	3.34×10^{-3}	4.76***
	Swamp (SW)	-2.22×10^{-1}	4.18***
	Terra-firme Pebas Formation (TFPB)	1.05×10^{-1}	3.79**
	Annual range of temperature (ART)	1.70×10^{-2}	3.60
	Soil cation exchange capacity (CEC)	-7.25×10^{-3}	3.21**
	Aboveground coarse woody biomass productivity (AGWBP)	-2.47×10^{-2}	2.04*
Synzoochory	Annual range of temperature (ART)	-1.12×10^{-1}	10.06
	Mean annual temperature (MAT)	2.07×10 ⁻¹	7.51
	Aboveground coarse woody biomass productivity (AGWBP)	1.53×10 ⁻¹	5.47
	Podzol (PZ)	-3.84×10^{-1}	4.36***
	Mean annual wind speed (WS)	1.95×10 ⁻¹	3.80**
	Swamp (SW)	3.95×10^{-1}	3.35**
	Mean annual precipitation (MAP)	1.27×10 ⁻⁴	2.92**
	Igapó (IG)	-1.67×10^{-1}	2.52*
Anemochory	Mean annual precipitation (MAP)	-3.03×10^{-4}	6.21
	Annual range of temperature (ART)	6.89×10^{-2}	5.54***
	Soil cation exchange capacity (CEC)	2.73×10 ⁻²	4.78 ^{***}
	Podzol (PZ)	4.57×10^{-1}	4.74***
	Mean annual wind speed (WS)	2.42×10^{-1}	4.35
	Precipitation seasonality (PS)	-7.19×10^{-3}	3.92**
	Swamp (SW)	3.67×10^{-1}	2.78*
	Igapó (IG)	1.89×10^{-1}	2.59*
	Aboveground coarse woody biomass productivity (AGWBP)	8.41×10^{-2}	2.66
Hydrochory	Igapó (IG)	1.52×10^{0}	14.27*
	Soil cation exchange capacity (CEC)	6.91×10^{-2}	8.29***
	Várzea (VA)	8.15×10 ⁻¹	7.24***
	Mean annual precipitation (MAP)	-3.90×10^{-4}	5.13**
	Mean annual wind speed (WS)	-4.62×10^{-1}	5.00
	Swamp (SW)	9.44×10^{-1}	4.89***
	Annual range of temperature (ART)	-7.46×10^{-2}	3.82***
	Aboveground coarse woody biomass productivity (AGWBP)	-1.51×10^{-1}	3.17*

Note: p-values of univariate tests were calculated by resampling 999 times (based on the probability integral transform PIT-trap resampling method; Wang et al., 2012) and using a Wald statistic (Warton, 2011).

The disperser-availability hypothesis was not well supported for endozoochory. The influence of frugivores on the geographic distribution of zoochorous trees requires further investigation, as our study was limited to a small subset of 25 sites and included only primates as a proxy of all frugivorous animals (Figure 4). While primates are effective dispersal agents of endozoochorous trees in the Neotropics (Fuzessy et al., 2016; Link & Di Fiore, 2006),

further analyses including information on the biomass of birds, bats, tapirs and fishes may give more insights on the role of frugivores in the distribution of endozoochory in Amazonia. The influence of scatter-hoarding rodents also requires further investigation, as they are considered very important for dispersing large seeds (many of them synzoochorous) in the Neotropics (Jansen et al., 2004, 2012). It is also known that when the size

^{*}p < .05.; **p < .01.; ***p < .001.

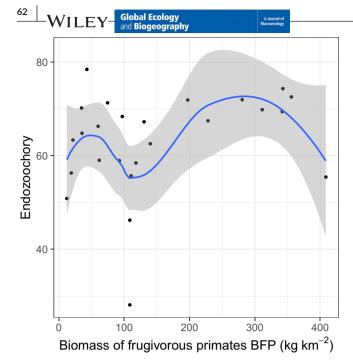


FIGURE 4 Loess regression illustrating the proportional abundance of endozoochory (%) as a function of the biomass of frugivorous primates (BFP) based on 25 sites. The 95% confidence interval is shown in grey shading.

of frugivorous communities declines as a result of hunting or deforestation (i.e., defaunation), the dispersal and recruitment of zoochorous trees can decrease, particularly for large-seeded species (Beck et al., 2013; Gardner et al., 2019; Muller-Landau, 2007; Stevenson, 2011; Terborgh et al., 2008). Our study did not explicitly consider the effects of defaunation on the geographic distribution of dispersal modes, but we suggest this is a key factor to consider in future studies given the increased rates of defaunation in tropical forests (Gardner et al., 2019).

4.2 | Resource-availability hypothesis

The resource-availability hypothesis was not well supported in our analysis. As predicted by this hypothesis we found a significant, positive relationship between zoochory (i.e., endozoochory and synzoochory) and mean annual precipitation. In agreement with this hypothesis, we also found significant, positive associations between endozoochory and fertile forest types (i.e., terra-firme Pebas Formation) as well as negative associations between zoochory and less fertile forest types (i.e., endozoochory and igapó, podzol and swamp forests, as well as synzoochory and podzol and igapó forests). However, only synzoochory (but not endozoochory) was significantly, positively associated with annual range of temperature. Also, contrary to the prediction, endozoochory was significantly, positively associated with precipitation seasonality and annual range of temperature, as well as significantly, negatively associated with soil

fertility in terms of soil cation exchange capacity. Contrary to the prediction, synzoochory was significantly, positively associated with the less fertile swamp forests.

On the other hand, anemochorous species were hypothesized to need fewer resources than zoochorous species for constructing their comparatively smaller seeds and dry diaspores (Tabarelli et al., 2003; Willson et al., 1989). In agreement with this hypothesis, we found a significant, positive association between anemochory and annual range of temperature, a significant, negative association with mean annual precipitation, and a significant increase in the less fertile podzol, swamp and igapó forests. However, contrary to the prediction, anemochory showed a significant, positive association with fertile soils in terms of soil cation exchange capacity, as well as a significant, negative association with precipitation seasonality. These trends suggest that the availability of resources for constructing zoochorous fruits does not adequately explain the proportional abundance of dispersal modes in Amazonia.

4.3 | Potential relationships between dispersal modes and forest dynamics

Changes in forest dynamics, resulting from climatic and soil fertility gradients, could affect the distribution of dispersal modes in Amazonia. In western Amazonia, more fertile soils in proximity to the Andean mountain range (Malhi et al., 2004; Quesada et al., 2012) would drive higher forest turnover (ter Steege et al., 2006). A higher forest turnover could increase the frequency of forest gaps that offer advantageous conditions for the recruitment of trees with small and medium seed sizes (many of them anemochorous and endozoochorous), as these can outcompete larger seeds under favourable germination conditions (Westoby et al., 2002). This could explain the westward increase in anemochory and endozoochory, as well as the significant, positive association of endozoochory with fertile forest types (i.e., terra-firme Pebas Formation) and the positive association of anemochory with fertile soils in terms of soil cation exchange capacity and productive areas in terms of aboveground coarse woody biomass productivity. On the other hand, a lower forest turnover in eastern Amazonia would favour the recruitment of large-seeded trees (many of them synzoochorous; ter Steege et al., 2006), as large seeds have competitive advantages in shady (Baraloto & Forget, 2007) and nutrient-deprived environments (Parolin, 2000; Westoby et al., 2002). This could explain the eastward increase in synzoochory. More fertile soils in western Amazonia could also increase fleshy fruit productivity per unit area and thus the availability of frugivores (Stevenson, 2001) that act as effective dispersers of endozoochorous trees in the Neotropics (Nunez-Iturri et al., 2008; Peres & Van Roosmalen, 2002). The hypothesized set of relationships that could drive the recruitment of anemochorous and endozoochorous trees in Amazonia is shown in Figure 6: high soil fertility would increase forest turnover and favour the

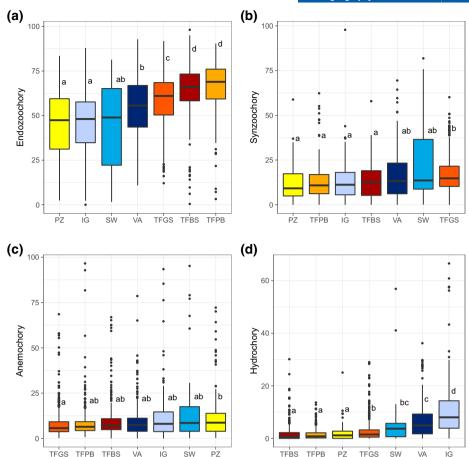


FIGURE 5 Boxplots illustrating the proportional abundance (%) of (a) endozoochory, (b) synzoochory, (c) anemochory and (d) hydrochory among forest types. Forest types: white-sand podzol forests (PZ), terra-firme forests on the Brazilian Shield (TFBS), terra-firme forests on the Guiana Shield (TFGS), terra-firme forests on the Pebas Formation (TFPB), igapó forests (IG), várzea forests (VA), swamp forests (SW). Lower-case letters show homogeneous subsets based on multiple comparison tests (Fisher's least significant difference procedure with Bonferroni corrections) following Kruskal-Wallis tests.

recruitment of trees with small and medium seed sizes (many of them anemochorous and endozoochorous), and also high soil fertility would increase fleshy fruit productivity per unit area and as a result increase the availability of frugivores that enhance the recruitment of endozoochorous trees.

Gradients in mean annual precipitation could further affect the distribution of dispersal modes in Amazonia. The higher occurrence of deciduous trees in drier forests (Ouédraogo et al., 2016; Van der Sande et al., 2016) would result in seasonal leaf shedding that has been shown to increase the dispersal distance of anemochorous seeds (Nathan & Katul, 2005). Seasonal leaf shedding would also favour the recruitment of trees with small seed sizes (many of them anemochorous) under advantageous germination conditions from increased access to sunlight (Moles & Westoby, 2004; Westoby et al., 2002). This could explain the significant, negative association between anemochory and mean annual precipitation. More fertile soils could also support the occurrence of deciduous trees, as opposed to evergreen trees that need to retain leaves with their nutrients in less fertile environments (Goldberg, 1982; Ouédraogo et al., 2016), which would enhance the recruitment of anemochorous trees in more fertile areas.

4.4 | Dispersal modes and forest types

Anemochory was significantly higher in swamp and igapó forests (as opposed to endozoochory in both forest types, as well as synzoochory in igapó forests). More open canopies in flooded forests (Alvarenga et al., 2018; De Almeida et al., 2016; Haugaasen & Peres, 2005) could favour the recruitment of anemochorous trees. Restricted mobility of terrestrial frugivores throughout the year in flooded forests (Alvarenga et al., 2018; Haugaasen & Peres, 2007) could also potentially decrease the dispersal of zoochorous trees in these forest types. On the other hand, synzoochory was significantly higher in swamp forests, which could be explained by the effective dispersal and recruitment of palm trees, many of them synzoochorous, in permanently flooded areas (ter Steege et al., 2019). The highly dynamic conditions of flooded forests would diversify dispersal modes and explain the high dissimilarity of tree dispersal modes (SES MPD) in these forest types compared to terra-firme forests (excluding podzols), the latter of which showed the highest dominance of zoochory (Supporting Information Table S6).

We also found that endozoochory and synzoochory were significantly lower in podzol forests while anemochory was significantly

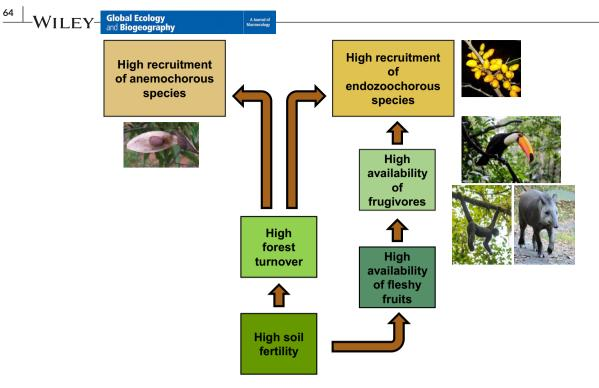


FIGURE 6 Diagram of potential causal relationships in the recruitment of anemochorous and endozoochorous trees in Amazonia. Soil fertility would affect plant recruitment by increasing forest turnover, favouring the recruitment of trees with small and medium seed sizes (many of them anemochorous and endozoochorous). More fertile soils would also increase fleshy fruit production per unit area and thus frugivore availability, favouring the recruitment of endozoochorous trees. Photos by Carmel Arquelau (Unsplash – toucan), Tomás Pinzón (Universidad de los Andes, Colombia – woolly monkey), Dušan Veverkolog (Unsplash – tapir) and DFC (first author – fruits).

higher in this forest type. Podzol forests are limited by water and nutrients in soils (Aragão et al., 2009). How these limitations affect fleshy fruit productivity, frugivore availability and/or the recruitment of zoochorous trees, requires further investigation. Trees with different dispersal modes would be able to recruit in podzol forests, explaining the high dissimilarity of dispersal modes (SES MPD). In contrast, less dissimilarity occurred in other terra-firme forests (excluding podzols), where zoochory showed the highest values.

4.5 | Anthropogenic influence on the geographic distribution of dispersal modes

Mounting evidence shows that Amazonian rain forests have been modified by humans and that their impact persists in current plant communities (Clement et al., 2015; Levis et al., 2017). Thus, the geographic distribution of dispersal modes may have also been influenced by the cultivation of domesticated species by pre-Columbian populations. Domesticated plants are particularly present in southwestern Amazonia and mainly consist of palm trees and species with fleshy fruits for human consumption (Levis et al., 2017), potentially explaining the high synzoochory values in the Llanos de Mojos, one of the most densely populated areas inhabited by the pre-Columbian Casarabe culture (Prümers et al., 2022). Furthermore, the geographic distribution of dispersal modes can be impacted by hunting and the subsequent defaunation, which may limit the recruitment of large-seeded trees (many of them synzoochorous;

Nunez-Iturri et al., 2008; Peres et al., 2016; Terborgh et al., 2008; Wright et al., 2007). We currently lack information on the relative contributions of each of these impacts upon the distribution of dispersal modes in Amazonia.

4.6 | Caveats and future research

In our study, dispersal modes were mainly defined based on diaspore morphology. We assumed that the most common dispersal mode in a particular species can be inferred from a combination of diaspore traits that are related to their most frequent dispersal agent (Table 2). However, the distribution of several species might result from less frequent dispersal agents and/or stochastic events (e.g., long-distance dispersal events that might not be mediated by a morphology-inferred dispersal agent; Green et al., 2021; Nathan et al., 2008). We encourage the development of experimental studies that correlate diaspore morphology with their most efficient dispersal mode, particularly within the tropics where ecological information of thousands of tree species remains limited. In addition, it would be more realistic to address that in some cases seeds may be dispersed by different dispersal agents (e.g., *Spondias* seeds may be swallowed or dropped by monkeys, swallowed by tapirs, and secondarily dispersed by water).

Plant functional traits (such as dispersal mode, seed size, leaf size, tree size, and wood density) covary (Westoby et al., 2002) and correlate with geographic and ecological factors (McGill et al., 2006). Our analyses were restricted to dispersal modes, but further exploring

the relationships between dispersal modes and other plant functional traits (e.g., leaf size, tree size, wood density), and how these traits vary geographically and within communities, may shed light on the drivers of the distribution of tree dispersal modes in Amazonian and other tropical forests. Explaining the geographic distribution of dispersal modes would benefit from exploring the geographic and within-community variation in plant functional traits associated with dispersal modes (e.g., seed size) and how they associate with frugivore functional traits (e.g., body and gape size).

The connections between dispersal modes, and other components of biodiversity and ecosystem services, in the face of increasing anthropogenic disturbance (from climate change, deforestation, soil erosion, construction of dams, and hunting), require further investigation. For instance, hunting in tropical regions can drive forest defaunation (Benítez-López et al., 2017), decreasing the dispersal and recruitment of zoochorous trees (Bello et al., 2015; Donoso et al., 2017) as well as the distance their seeds can reach (Fricke et al., 2022). This alters forest tree composition (Beck et al., 2013) and drives cascading effects that include reductions in forest carbon stocks (Bello et al., 2015; Dirzo et al., 2014; Gardner et al., 2019; Peres et al., 2016) and in the ability of species to adapt to climate change (Fricke et al., 2022).

5 | CONCLUSIONS

Examining the main underlying factors resulting in the geographic distribution of tree dispersal modes is important to unravel the drivers of plant recruitment, biodiversity persistence, and delivery of ecosystem services in Amazonian and other tropical forests. Here, we tested two hypotheses to explain the distribution of dispersal modes in Amazonia. We found partial support for the disperseravailability hypothesis given the limited dataset to analyse the effect of frugivores, and no strong support for the resource-availability hypothesis. These results highlight that forest types are important in the distribution of dispersal modes in Amazonia, and that the geographic distribution of abiotic dispersal modes can be predicted by considering the mean annual wind speed (for anemochory) and the presence of flooded areas (for hydrochory). On the other hand, it is hypothesized that higher soil fertility could increase the occurrence of anemochory and endozoochory in western Amazonia via increased forest turnover, and for endozoochory also through increased availability of frugivores. In contrast, synzoochory (characterized by the largest seed sizes among dispersal modes) could be favoured in the less fertile and hence more stable environments in eastern Amazonia. Anemochory could be favoured where more open canopies facilitate the recruitment of their comparatively smaller seeds (i.e., in drier forests, flooded forests and podzol forests) or where frugivores are limited. It is also possible that the high values of synzoochory found in south-western Amazonia reflect the pre-Columbian cultivation of domesticated palm trees in the region. Current anthropogenic activities might disrupt ecological interactions that drive the recruitment of trees based on their dispersal mode, with potentially disastrous consequences for the resilience of

Amazonian forests. Further studies on the role of ongoing humandriven anthropogenic degradation (e.g., considering climate change, large-scale deforestation and soil erosion, construction of dams, and uncontrolled hunting) in the distribution of dispersal modes could lead to the implementation of better management practices and policies for the conservation of Amazonia.

ACKNOWLEDGMENTS

DFC acknowledges financial support from the Colombian institution Departamento Administrativo de Ciencia, Tecnología e Innovación COLCIENCIAS (Convocatoria 529 para estudios de doctorado en el exterior). PRS acknowledges the Faculty of Sciences, Universidad de los Andes, for financial support (INV-2021-128-2268). Multiple plots were installed and maintained with resources from the Brazilian Program for Biodiversity Research (PPBio), the National Institute for Amazonian Biodiversity (INCT-CENBAM) and the Fundação de Amparo à Pesquisa do Estado do Amazonas (FAPEAM). We acknowledge Prof. Kyle Dexter at the School of GeoSciences, University of Edinburgh, for providing data on vegetation plots, as well as three anonymous referees for their valuable comments. The authors do not declare any conflict of interest. Open access publishing facilitated by The University of Queensland, as part of the Wiley - The University of Queensland agreement via the Council of Australian University Librarians.

[Correction added on 24 November 2022, after first online publication: Projekt CAUL funding statement has been added.]

DATA AVAILABILITY STATEMENT

The percentages of dispersal modes per plot are included as Supporting Information (Table S7, based on 5433 species and morphospecies within 1877 tree-inventory plots across terra-firme, seasonally flooded, and permanently flooded forests in Amazonia). The dispersal modes assigned to these 5433 species and morphospecies are also included as Supporting Information (Table S8).

ORCID

Diego F. Correa https://orcid.org/0000-0002-6510-4906

Pablo R. Stevenson https://orcid.org/0000-0003-2394-447X

Maria Natalia Umaña https://orcid.org/0000-0001-5876-7720

Bruno Garcia Luize https://orcid.org/0000-0002-8384-8386

Thaiane R. Sousa https://orcid.org/0000-0003-0598-4996

James A. Comiskey https://orcid.org/0000-0001-6710-1269

Alfonso Alonso https://orcid.org/0000-0001-6860-8432

J. Sebastián Tello https://orcid.org/0000-0003-2539-6796

Angela Cano https://orcid.org/0000-0002-5090-7730

Edmar Almeida de Oliveira https://orcid.org/0000-0002-6446-3376

Hans ter ter Steege https://orcid.org/0000-0002-8738-2659

REFERENCES

Albert, S., Flores, O., Rouget, M., Wilding, N., & Strasberg, D. (2018). Why are woody plants fleshy-fruited at low elevations? Evidence from a high-elevation oceanic Island. *Journal of Vegetation Science*, 29(5), 847–858.

Aldana, A. M., Villanueva, B., Cano, Á., Correa, D. F., Umaña, M. N., Casas, L. F., Cárdenas, S., Henao-Diaz, L. F., & Stevenson, P. R. (2017).

- Drivers of biomass stocks in northwestern south American forests: Contributing new information on the neotropics. *Forest Ecology and Management*, 389, 86–95.
- Almeida-Neto, M., Campassi, F., Galetti, M., Jordano, P., & Oliveira-Filho, A. (2008). Vertebrate dispersal syndromes along the Atlantic forest: Broad-scale patterns and macroecological correlates. *Global Ecology and Biogeography*. 17(4), 503–513.
- Alvarenga, G. C., Ramalho, E. E., Baccaro, F. B., da Rocha, D. G., Ferreira-Ferreira, J., & Bobrowiec, P. E. D. (2018). Spatial patterns of medium and large size mammal assemblages in várzea and terra firme forests, Central Amazonia, Brazil. PLoS One, 13(5), e0198120.
- Amazon Tree Diversity Network. (2020). http://atdn.myspecies.info/
- Aragão, L. E. O. C., Malhi, Y., Metcalfe, D. B., Silva-Espejo, J. E., Jiménez, E., Navarrete, D., Almeida, S., Costa, A. C., Salinas, N., Phillips, O. L., Anderson, L. O., Alvarez, E., Baker, T. R., Goncalvez, P. H., Huamán-Ovalle, J., Mamani-Solórzano, M., Meir, P., Monteagudo, A., Patiño, S., ... Vásquez, R. (2009). Above- and below-ground net primary productivity across ten Amazonian forests on contrasting soils. *Biogeosciences*, 6(12), 2759–2778. https://doi.org/10.5194/bg-6-2759-2009
- Arnell, N. W., & Gosling, S. N. (2013). The impacts of climate change on river flow regimes at the global scale. *Journal of Hydrology*, 486, 351–364.
- Baraloto, C., & Forget, P. M. (2007). Seed size, seedling morphology, and response to deep shade and damage in neotropical rain forest trees. *American Journal of Botany*, *94*(6), 901–911.
- Beck, H., Snodgrass, J. W., & Thebpanya, P. (2013). Long-term exclosure of large terrestrial vertebrates: Implications of defaunation for seedling demographics in the Amazon rainforest. *Biological Conservation*, 163, 115–121.
- Bello, C., Galetti, M., Pizo, M. A., Magnago, L. F. S., Rocha, M. F., Lima, R. A., Peres, C. A., Ovaskainen, O., & Jordano, P. (2015). Defaunation affects carbon storage in tropical forests. *Science Advances*, 1(11), e1501105.
- Benítez-López, A., Alkemade, R., Schipper, A. M., Ingram, D. J., Verweij, P. A., Eikelboom, J. A. J., & Huijbregts, M. A. J. (2017). The impact of hunting on tropical mammal and bird populations. *Science*, 356(6334), 180–183. https://doi.org/10.1126/science.aaj1891
- Butler, D. W., Green, R., Lamb, D., McDonald, W., & Forster, P. (2007). Biogeography of seed-dispersal syndromes, life-forms and seed sizes among woody rain-forest plants in Australia's subtropics. *Journal of Biogeography*, 34(10), 1736–1750.
- Carvalho, E. A., Jr., Hawes, J. E., & Haugaasen, T. (2022). Potential losses of animal-dispersed trees due to selective logging in Amazonian forest concessions. *Trees, Forests and People*, *9*, 100316.
- Chapman, H., Cordeiro, N. J., Dutton, P., Wenny, D., Kitamura, S., Kaplin, B., Melo, F. P., & Lawes, M. J. (2016). Seed-dispersal ecology of tropical montane forests. *Journal of Tropical Ecology*, 32(5), 437–454.
- Chen, S. C., Cornwell, W. K., Zhang, H. X., & Moles, A. T. (2017). Plants show more flesh in the tropics: Variation in fruit type along latitudinal and climatic gradients. *Ecography*, 40(4), 531–538.
- Clement, C. R., Denevan, W. M., Heckenberger, M. J., Junqueira, A. B., Neves, E. G., Teixeira, W. G., & Woods, W. I. (2015). The domestication of Amazonia before European conquest. *Proceedings of the Royal Society B: Biological Sciences*, 282(1812), 20150813.
- Coelho de Souza, F., Dexter, K. G., Phillips, O. L., Pennington, R. T., Neves, D., Sullivan, M. J., Alvarez-Davila, E., Alves, Á., Amaral, I., Andrade, A., Aragao, L. E. O. C., Araujo-Murakami, A., Arets, E. J. M. M., Arroyo, L., Aymard, C. G. A., Bánki, O., Baraloto, C., Barroso, J. G., Boot, R. G. A., ... Baker, T. R. (2019). Evolutionary diversity is associated with wood productivity in Amazonian forests. *Nature Ecology & Evolution*, 3(12), 1754–1761.
- Comita, L. S., Queenborough, S. A., Murphy, S. J., Eck, J. L., Xu, K., Krishnadas, M., Beckman, N., Zhu, Y., & Gómez-Aparicio, L. (2014). Testing predictions of the Janzen-Connell hypothesis: A

- meta-analysis of experimental evidence for distance-and density-dependent seed and seedling survival. *Journal of Ecology*, 102(4), 845–856.
- Connell, J. H. (1971). On the role of natural enemies in preventing competitive exclusion in some marine animals and in rain forest trees. In P. J. Den Boer & G. R. Gradwell (Eds.), *Dynamics of populations* (Vol. 298, p. 312). Centre for Agricultural Publishing and Documentation.
- Correa, D. F., Álvarez, E., & Stevenson, P. R. (2015). Plant dispersal systems in neotropical forests: Availability of dispersal agents or availability of resources for constructing zoochorous fruits? *Global Ecology and Biogeography*, 24(2), 203–214. https://doi.org/10.1111/geb.12248
- Correa-Gómez, D. F., Stevenson, P. R., Álvarez, E., Aldana, A. M., Umaña, M., Cano, Á., Adarve, J., Benítez, D., Castaño, A., Cogollo, Á., Devia, W., Fernandez Mendez, F., García, L. M., González, M. S., Restrepo, J. O. V., Velázquez, C., & Hildebrand, P. (2013). Frequency and abundance patterns of plant dispersal systems in Colombian forests and their relationships with the geographic regions of the country. *Colombia Forestal*, 16(1), 33–51.
- De Almeida, D. R. A., Nelson, B. W., Schietti, J., Gorgens, E. B., Resende, A. F., Stark, S. C., & Valbuena, R. (2016). Contrasting fire damage and fire susceptibility between seasonally flooded forest and upland forest in the Central Amazon using portable profiling LiDAR. Remote Sensing of Environment, 184, 153–160.
- de Mendiburu, F. (2020). Package 'agricolae': Statistical procedures for agricultural research. R package. R Core Team
- Dirzo, R., Young, H. S., Galetti, M., Ceballos, G., Isaac, N. J., & Collen, B. (2014). Defaunation in the Anthropocene. Science, 345(6195), 401–406.
- Donoso, I., Schleuning, M., García, D., & Fründ, J. (2017). Defaunation effects on plant recruitment depend on size matching and size tradeoffs in seed-dispersal networks. *Proceedings of the Royal Society B: Biological Sciences*, 284(1855), 20162664.
- Fick, S. E., & Hijmans, R. J. (2017). WorldClim 2: New 1-km spatial resolution climate surfaces for global land areas. *International Journal of Climatology*, 37(12), 4302–4315.
- Fricke, E. C., Ordonez, A., Rogers, H. S., & Svenning, J.-C. (2022). The effects of defaunation on plants' capacity to track climate change. *Science*, 375(6577), 210–214. https://doi.org/10.1126/science.abk3510
- Fuzessy, L. F., Cornelissen, T. G., Janson, C., & Silveira, F. A. (2016). How do primates affect seed germination? A meta-analysis of gut passage effects on neotropical plants. *Oikos*, 125(8), 1069–1080.
- Fuzessy, L. F., Janson, C., & Silveira, F. A. O. (2018). Effects of seed size and frugivory degree on dispersal by neotropical frugivores. *Acta Oecologica*, 93, 41–47. https://doi.org/10.1016/j.actao.2018.10.004
- Gardner, C. J., Bicknell, J. E., Baldwin-Cantello, W., Struebig, M. J., & Davies, Z. G. (2019). Quantifying the impacts of defaunation on natural forest regeneration in a global meta-analysis. *Nature Communications*. 10(1), 1-7.
- Gentry, A. H., & Vasquez, R. (1993). A field guide to the families and genera of woody plants of Northwest South America (Colombia, Ecuador, Peru): With supplementary notes on herbaceous taxa. Conservation International.
- Goldberg, D. E. (1982). The distribution of evergreen and deciduous trees relative to soil type: An example from the Sierra Madre, Mexico, and a general model. *Ecology*, 63(4), 942–951.
- Green, A. J., Baltzinger, C., & Lovas-Kiss, Á. (2021). Plant dispersal syndromes are unreliable, especially for predicting zoochory and long-distance dispersal. *Oikos*. 1–11. https://doi.org/10.1111/oik.08327
- Haugaasen, T., & Peres, C. A. (2005). Tree phenology in adjacent Amazonian flooded and unflooded forests 1. Biotropica: The Journal of Biology and Conservation, 37(4), 620–630.
- Haugaasen, T., & Peres, C. A. (2007). Vertebrate responses to fruit production in Amazonian flooded and unflooded forests. *Biodiversity and Conservation*, 16(14), 4165–4190.

- Hengl, T., de Jesus, J. M., Heuvelink, G. B., Gonzalez, M. R., Kilibarda, M., Blagotić, A., Shangguan, W., Wright, M. N., Geng, X., Bauer-Marschallinger, B., Guevara, M. A., Vargas, R., MacMillan, R. A., Batjes, N. H., Leenaars, J. G. B., Ribeiro, E., Wheeler, I., Mantel, S., & Kempen, B. (2017). SoilGrids250m: Global gridded soil information based on machine learning. PLoS One, 12(2), 1–40.
- Henneron, L., Sarthou, C., de Massary, J. C., & Ponge, J. F. (2019). Habitat diversity associated to island size and environmental filtering control the species richness of rock-savanna plants in neotropical inselbergs. Ecography, 42(9), 1536–1547.
- Hoorn, C., Wesselingh, F., ter Steege, H., Bermudez, M., Mora, A., Sevink, J., Sanmartín, I., Sanchez-Meseguer, A., Anderson, C. L., Figueiredo, J. P., Jaramillo, C., Riff, D., Negri, F. R., Hooghiemstra, H., Lundberg, J., Stadler, T., Särkinen, T., & Antonelli, A. (2010). Amazonia through time: Andean uplift, climate change, landscape evolution, and biodiversity. Science, 330(6006), 927-931.
- Howe, H. F., & Smallwood, J. (1982). Ecology of seed dispersal. *Annual Review of Ecology and Systematics*, 13(1), 201–228.
- Hughes, L., Westoby, M., & Johnson, A. (1993). Nutrient costs of vertebrate-and ant-dispersed fruits. Functional Ecology, 7, 54–62.
- Jansen, P. A., Bongers, F., & Hemerik, L. (2004). Seed mass and mast seeding enhance dispersal by a neotropical scatter-hoarding rodent. *Ecological Monographs*, 74(4), 569–589.
- Jansen, P. A., Hirsch, B. T., Emsens, W.-J., Zamora-Gutierrez, V., Wikelski, M., & Kays, R. (2012). Thieving rodents as substitute dispersers of megafaunal seeds. Proceedings of the National Academy of Sciences of the United States of America, 109(31), 12610–12615.
- Janzen, D. H. (1970). Herbivores and the number of tree species in tropical forests. The American Naturalist, 104(940), 501–528.
- Jordano, P. (1995). Angiosperm fleshy fruits and seed dispersers: A comparative analysis of adaptation and constraints in plant-animal interactions. The American Naturalist, 145(2), 163–191.
- Kembel, S. W., Cowan, P. D., Helmus, M. R., Cornwell, W. K., Morlon, H., Ackerly, D. D., Blomberg, S. P., & Webb, C. O. (2010). Picante: R tools for integrating phylogenies and ecology. *Bioinformatics*, 26(11), 1463–1464.
- Kling, M. M., & Ackerly, D. D. (2020). Global wind patterns and the vulnerability of wind-dispersed species to climate change. *Nature Climate Change*. 10(9), 868–875. https://doi.org/10.1038/s41558-020-0848-3
- Laliberté, E., Legendre, P., Shipley, B., & Laliberté, M. E. (2020). Package 'FD': Measuring functional diversity from multiple traits, and other tools for functional ecology. R package. R Core Team
- Langerwisch, F., Rost, S., Gerten, D., Poulter, B., Rammig, A., & Cramer, W. (2013). Potential effects of climate change on inundation patterns in the Amazon Basin. *Hydrology and Earth System Sciences*, 17(6), 2247.
- Levis, C., Costa, F. R., Bongers, F., Peña-Claros, M., Clement, C. R., Junqueira, A. B., Neves, E. G., Tamanaha, E. K., Figueiredo, F. O., Salomão, R. P., Castilho, C. V., Magnusson, W. E., Phillips, O. L., Guevara, J. E., Sabatier, D., Molino, J. F., López, D. C., Mendoza, A. M., Pitman, N. C., ... ter Steege, H. (2017). Persistent effects of pre-Columbian plant domestication on Amazonian forest composition. *Science*, 355(6328), 925–931.
- Link, A., & Di Fiore, A. (2006). Seed dispersal by spider monkeys and its importance in the maintenance of neotropical rain-forest diversity. *Journal of Tropical Ecology*, 22(3), 235–246.
- Malhi, Y., Baker, T. R., Phillips, O. L., Almeida, S., Alvarez, E., Arroyo, L., Chave, J., Czimczik, C. I., Fiore, A. D., Higuchi, N., Killeen, T. J., Laurance, S. G., Laurance, W. F., Lewis, S. L., Mercado Montoya, L. M., Monteagudo, A., Neill, D. A., Vargas, P. N., Patiño, S., ... Lloyd, J. (2004). The above-ground coarse wood productivity of 104 neotropical forest plots. Global Change Biology, 10(5), 563–591.
- Massi, K. G., Bird, M., Marimon, B. S., Marimon, B. H., Nogueira, D. S., Oliveira, E. A., Phillips, O. L., Quesada, C. A., Andrade, A. S., Brienen, R. J., & Camargo, J. L. (2017). Does soil pyrogenic carbon determine plant functional traits in Amazon Basin forests? *Plant Ecology*, 218(9), 1047–1062.

- McGill, B. J., Enquist, B. J., Weiher, E., & Westoby, M. (2006). Rebuilding community ecology from functional traits. *Trends in Ecology & Evolution*, 21(4), 178–185.
- Moles, A. T., Ackerly, D. D., Tweddle, J. C., Dickie, J. B., Smith, R., Leishman, M. R., Mayfield, M. M., Pitman, A., Wood, J. T., & Westoby, M. (2007). Global patterns in seed size. *Global Ecology and Biogeography*, 16(1), 109–116.
- Moles, A. T., & Westoby, M. (2004). Seedling survival and seed size: A synthesis of the literature. *Journal of Ecology*, 92(3), 372–383.
- Muller-Landau, H. C. (2007). Predicting the long-term effects of hunting on plant species composition and diversity in tropical forests. *Biotropica*, 39(3), 372–384.
- Muller-Landau, H. C., Wright, S. J., Calderón, O., Condit, R., & Hubbell, S. P. (2008). Interspecific variation in primary seed dispersal in a tropical forest. *Journal of Ecology*, 96(4), 653–667.
- Nathan, R., & Katul, G. G. (2005). Foliage shedding in deciduous forests lifts up long-distance seed dispersal by wind. *Proceedings of the National Academy of Sciences of the United States of America*, 102(23), 8251–8256.
- Nathan, R., & Muller-Landau, H. C. (2000). Spatial patterns of seed dispersal, their determinants and consequences for recruitment. Trends in Ecology & Evolution, 15(7), 278–285.
- Nathan, R., Schurr, F. M., Spiegel, O., Steinitz, O., Trakhtenbrot, A., & Tsoar, A. (2008). Mechanisms of long-distance seed dispersal. *Trends in Ecology & Evolution*, 23(11), 638–647. https://doi.org/10.1016/j.tree.2008.08.003
- Nunez-Iturri, G., Olsson, O., & Howe, H. F. (2008). Hunting reduces recruitment of primate-dispersed trees in Amazonian Peru. *Biological Conservation*, 141(6), 1536–1546.
- Ouédraogo, D. Y., Fayolle, A., Gourlet-Fleury, S., Mortier, F., Freycon, V., Fauvet, N., Rabaud, S., Cornu, G., Bénédet, F., Gillet, J. F., & Oslisly, R. (2016). The determinants of tropical forest deciduousness: Disentangling the effects of rainfall and geology in Central Africa. Journal of Ecology, 104(4), 924–935.
- Parolin, P. (2000). Seed mass in Amazonian floodplain forests with contrasting nutrient supplies. *Journal of Tropical Ecology*, 16(3), 417–428.
- Peres, C. A., Emilio, T., Schietti, J., Desmoulière, S. J., & Levi, T. (2016). Dispersal limitation induces long-term biomass collapse in over-hunted Amazonian forests. Proceedings of the National Academy of Sciences of the United States of America, 113(4), 892–897.
- Peres, C. A., & Van Roosmalen, M. (2002). Primate frugivory in two speciesrich neotropical forests: Implications for the demography of largeseeded plants in overhunted areas. In Seed dispersal and frugivory: Ecology, evolution and conservation. Third international symposiumworkshop on frugivores and seed dispersal (pp. 407–421). CABI Publishing.
- Podani, J. (1999). Extending Gower's general coefficient of similarity to ordinal characters. *Taxon*, 48(2), 331–340.
- Prümers, H., Betancourt, C. J., Iriarte, J., Robinson, M., & Schaich, M. (2022). Lidar reveals pre-Hispanic low-density urbanism in the Bolivian Amazon. *Nature*, 606(7913), 325–328.
- Quesada, C. A., Phillips, O. L., Schwarz, M., Czimczik, C. I., Baker, T. R., Patiño, S., Fyllas, N. M., Hodnett, M. G., Herrera, R., Almeida, S., & Alvarez Dávila, E. (2012). Basin-wide variations in Amazon forest structure and function are mediated by both soils and climate. *Biogeosciences*, 9(6), 2203–2246.
- R Core Team. (2022). R: A language and environment for statistical computing.

 R Foundation for Statistical Computing https://www.R-project.org/
- Schöngart, J., Wittmann, F., Faria de Resende, A., Assahira, C., Sousa Lobo, G., Rocha Duarte Neves, J., da Rocha, M., Biem Mori, G., Costa Quaresma, A., Oreste Demarchi, L., Weiss Albuquerque, B., Feitosa, Y. O., da Silva Costa, G., Feitoza, G. V., Durgante, F. M., Lopes, A., Trumbore, S. E., Freire Silva, T. S., ter Steege, H., ... Piedade, M. T. F. (2021). The shadow of the Balbina dam: A synthesis of over 35 years of downstream impacts on floodplain forests in Central Amazonia. Aquatic Conservation: Marine and Freshwater Ecosystems, 31(5), 1117–1135. https://doi.org/10.1002/aqc.3526

- Stevenson, P., Pineda, M., & Samper, T. (2005). Influence of seed size on dispersal patterns of woolly monkeys (Lagothrix lagothricha) at Tinigua Park, Colombia. Oikos, 110(3), 435-440.
- Stevenson, P. R. (2001). The relationship between fruit production and primate abundance in neotropical communities. Biological Journal of the Linnean Society, 72(1), 161-178.
- Stevenson, P. R. (2011). The abundance of large Ateline monkeys is positively associated with the diversity of plants regenerating in neotropical forests. Biotropica, 43(4), 512-519.
- Stevenson, P. R. (2016). Neotropical primate communities: Effects of disturbance, resource production and forest type heterogeneity. American Journal of Primatology, 78(4), 391-401.
- Stevenson, P. R., Quiñones, M. J., & Castellanos, M. C. (2000). Guía de frutos de los bosques del Río Duda, La Macarena, Colombia. Netherlands Committee for IUCN, Tropical Rain Forest Programme.
- Tabarelli, M., & Peres, C. A. (2002). Abiotic and vertebrate seed dispersal in the Brazilian Atlantic forest: Implications for forest regeneration. Biological Conservation, 106(2), 165-176.
- Tabarelli, M., Vicente, A., & Barbosa, D. (2003). Variation of seed dispersal spectrum of woody plants across a rainfall gradient in North-Eastern Brazil. Journal of Arid Environments, 53(2), 197-210.
- ter Steege, H., Henkel, T. W., Helal, N., Marimon, B. S., Marimon-Junior, B. H., Huth, A., Groeneveld, J., Sabatier, D., Coelho, L. S., Filho, D. A. L., Salomão, R. P., Amaral, I. L., Matos, F. D. A., Castilho, C. V., Phillips, O. L., Guevara, J. E., Carim, M. J. V., Cárdenas López, D., Magnusson, W. E., ... Melgaço, K. (2019). Rarity of monodominance in hyperdiverse Amazonian forests. Scientific Reports, 9(1), 1-15. https://doi. org/10.1038/s41598-019-50323-9
- ter Steege, H., Pitman, N. C., Phillips, O. L., Chave, J., Sabatier, D., Duque, A., Molino, J. F., Prévost, M. F., Spichiger, R., Castellanos, H., von Hildebrand, P., & Vásquez, R. (2006). Continentalscale patterns of canopy tree composition and function across Amazonia. Nature, 443(7110), 444-447. https://doi.org/10.1038/ nature05134
- ter Steege, H., Pitman, N. C., Sabatier, D., Baraloto, C., Salomão, R. P., Guevara, J. E., Phillips, O. L., Castilho, C. V., Magnusson, W. E., Molino, J. F., Monteagudo, A., Núñez Vargas, P., Montero, J. C., Feldpausch, T. R., Coronado, E. N., Killeen, T. J., Mostacedo, B., Vasquez, R., Assis, R. L., ... Silman, M. R. (2013). Hyperdominance in the Amazonian tree flora. Science, 342(6156), 1243092. https://doi. org/10.1126/science.1243092
- ter Steege, H., Prado, P. I., Lima, R. A. F., Pos, E., de Souza Coelho, L., de Andrade Lima Filho, D., Salomão, R. P., Amaral, I. L., de Almeida Matos, F. D., Castilho, C. V., Phillips, O. L., Guevara, J. E., de Jesus Veiga Carim, M., Cárdenas López, D., Magnusson, W. E., Wittmann, F., Martins, M. P., Sabatier, D., Irume, M. V., ... Pickavance, G. (2020). Biased-corrected richness estimates for the Amazonian tree flora. Scientific Reports, 10(1), 10130. https://doi.org/10.1038/s41598-020-66686-3
- ter Steege, H., Sabatier, D., Castellanos, H., Van Andel, T., Duivenvoorden, J., Adalardo De Oliveira, A., Ek, R., Lilwah, R., Maas, P., & Mori, S. (2000). An analysis of the floristic composition and diversity of Amazonian forests including those of the Guiana Shield. Journal of Tropical Ecology, 16(6), 801-828. https://doi.org/10.1017/s0266 467400001735
- Terborgh, J., Nuñez-Iturri, G., Pitman, N. C., Valverde, F. H. C., Alvarez, P., Swamy, V., Pringle, E. G., & Paine, C. E. (2008). Tree recruitment in an empty forest. Ecology, 89(6), 1757-1768.
- Timpe, K., & Kaplan, D. (2017). The changing hydrology of a dammed Amazon. Science Advances, 3(11), e1700611.

- Tovar, C., Melcher, I., Kusumoto, B., Cuesta, F., Cleef, A., Meneses, R. I., Halloy, S., Llambí, L. D., Beck, S., Muriel, P., & Jaramillo, R. (2020). Plant dispersal strategies of high tropical alpine communities across the Andes. Journal of Ecology, 108(5), 1910-1922.
- Tucker, C. M., Cadotte, M. W., Carvalho, S. B., Davies, T. J., Ferrier, S., Fritz, S. A., Grenver, R., Helmus, M. R., Jin, L. S., Mooers, A. O., Pavoine, S., Purschke, O., Redding, D. W., Rosauer, D. F., Winter, M., & Mazel, F. (2017). A guide to phylogenetic metrics for conservation, community ecology and macroecology. Biological Reviews, 92(2), 698-715.
- Umaña, M. N., Correa, D. F., Cano, Á., Casas, L. F., Cárdenas, S., Villanueva, B., & Stevenson, P. (2018). Diversity of dispersal Systems in Igapó Forests: An analysis of local tree diversity, species turnover, and dispersal systems. In R. W. Myster (Ed.), Igapó (black-water flooded forests) of the Amazon Basin (pp. 23-35). Springer International Publishing.
- Umaña, M. N., Stevenson, P., Hurtado, A., Correa, D., & Medina, I. (2011). Dispersal syndromes among three landscape units in Colombian lowland Amazonia. The International Journal of Plant Reproductive Biology, 3(2), 155-159.
- Van der Pijl, L. (1982). Principles of dispersal. Springer Verlag.
- Van der Sande, M. T., Arets, E. J. M. M., Peña-Claros, M., de Avila, A. L., Roopsind, A., Mazzei, L., Ascarrunz, N., Finegan, B., Alarcón, A., Cáceres-Siani, Y., Licona, J. C., Ruschel, A., Toledo, M., & Poorter, L. (2016). Old-growth neotropical forests are shifting in species and trait composition. Ecological Monographs, 86(2), 228-243.
- Van Roosmalen, M. (1985). Fruits of the Guianan flora. National Herbarium of the Netherlands.
- Vasconcelos, T., Boyko, J. D., & Beaulieu, J. M. (2021). Linking mode of seed dispersal and climatic niche evolution in flowering plants. Journal of Biogeography. 1–14. https://doi.org/10.1111/jbi.14292
- Venter, O., Sanderson, E. W., Magrach, A., Allan, J. R., Beher, J., Jones, K. R., Possingham, H. P., Laurance, W. F., Wood, P., Fekete, B. M., Levy, M. A., & Watson, J. E. (2016). Sixteen years of change in the global terrestrial human footprint and implications for biodiversity conservation. Nature Communications, 7, 12558. https://doi.org/10.1038/ ncomms12558
- Wang, Y., Naumann, U., Wright, S. T., & Warton, D. I. (2012). Mvabund-An R package for model-based analysis of multivariate abundance data. Methods in Ecology and Evolution, 3(3), 471-474.
- Warton, D. I. (2011). Regularized sandwich estimators for analysis of high-dimensional data using generalized estimating equations. Biometrics, 67(1), 116-123.
- Warton, D. I., Thibaut, L., & Wang, Y. A. (2017). The PIT-trap-A "modelfree" bootstrap procedure for inference about regression models with discrete, multivariate responses. PLoS One, 12(7), e0181790.
- Westoby, M., Falster, D. S., Moles, A. T., Vesk, P. A., & Wright, I. J. (2002). Plant ecological strategies: Some leading dimensions of variation between species. Annual Review of Ecology and Systematics, 33(1), 125-159.
- Willson, M. F., Irvine, A., & Walsh, N. G. (1989). Vertebrate dispersal syndromes in some Australian and New Zealand plant communities. with geographic comparisons. Biotropica, 21(2), 133-147.
- Wright, S. J., Calderón, O., Hernandéz, A., Detto, M., & Jansen, P. A. (2016). Interspecific associations in seed arrival and seedling recruitment in a neotropical forest. Ecology, 97(10), 2780-2790.
- Wright, S. J., Hernandéz, A., & Condit, R. (2007). The bushmeat harvest alters seedling banks by favoring lianas, large seeds, and seeds dispersed by bats, birds, and wind. Biotropica, 39(3), 363-371.
- Wunderle, J. M., Jr. (1997). The role of animal seed dispersal in accelerating native forest regeneration on degraded tropical lands. Forest Ecology and Management, 99(1-2), 223-235.

BIOSKETCHES

Diego F. Correa is a postdoctoral researcher at the University of Queensland. He is interested in the conservation of biological diversity and in the understanding of tropical ecosystems functioning under increasing anthropogenic threats, applying geographic information systems and statistics.

Pablo R. Stevenson is the director of the Laboratory of Tropical Forest Ecology and Primatology at the Universidad de Los Andes (Colombia). He is interested in plant ecology, primatology, animal behaviour and evolutionary ecology, and manages a network of thirty-eight 1-ha permanent vegetation plots around Colombia's lowland forests and more than fifty-four 0.1-ha plots in sub-Aandean forests.

Maria Natalia Umaña is an assistant professor at the University of Michigan. Her research focuses on forest community ecology and functional ecology in tropical regions.

ATDN is a network of over 200 botanists, zoologists, anthropologists and ecologists that share data of over 2000 Amazonian tree plots to jointly study all aspects of the Amazon Tree Flora.

SUPPORTING INFORMATION

Additional supporting information can be found online in the Supporting Information section at the end of this article.

How to cite this article: Correa, D. F., Stevenson, P. R., Umaña, M. N., Coelho, L. d. S., Lima Filho, D. d. A., Salomão, R. P., Amaral, I. L. d., Wittmann, F., Matos, F. D. d., Castilho, C. V., Phillips, O. L., Guevara, J. E., Carim, M. d. J., Magnusson, W. E., Sabatier, D., Molino, J.-F., Irume, M. V., Martins, M. P., Guimarães, J. R. d. ... ter Steege, H. (2023). Geographic patterns of tree dispersal modes in Amazonia and their ecological correlates. *Global Ecology and Biogeography*, 32, 49–69. https://doi.org/10.1111/geb.13596